

City of Sebastopol Design Review Board Staff Report

Meeting Date: September 7, 2022

Agenda Item: 7C

<u>To</u>: Design Review Board

From: John Jay, Associate Planner

Subject: Design Review and Tree Protection

Recommendation: Approve with conditions

Applicant/Owner: Habitat for Humanity/Jeff Katz

File Number: 2022-006

Address: 333 North Main Street

CEQA Status: Exempt

General Plan: Central Core (CC)
Zoning: Downtown Core (CD)

Introduction:

The Habitat for Humanity group is proposing four townhomes that consist of three bedrooms, one car garages, and a roof top community garden. This project has had preliminary reviews with the Planning Commission on September 28, 2021, and with the Design Review Board on November 3, 2021. The applicant has taken in those comments and provided the current proposal. The project was approved with a recommendation to City Council from the Planning Commission at their June 14, 2022, meeting and was then approved the City Council on August 2, 2022.

Project Description:

This project proposes four, two story townhomes that consist of three bedrooms and a one car garage. Each townhome includes a private rear patio as well as partially covered front porches that face North Main Street. The project also proposes to remove four trees in total which include two Monterey Cypress trees and two smaller ornamentals which are not listed on the protected tree list for the city of Sebastopol.

General Plan Consistency:

This project is consistent with the following General Plan policies as shown below.

- Goal LU1 Maintain Sebastopol as a unique, charming, and environmentally sensitive small town that provides residents, businesses, and visitors with opportunities to enjoy a high quality of life.
- Policy LU 1-2: Avoid urban sprawl by concentrating development within the City limits; favor infill development over annexation.
- Policy LU 5-5: Strongly encourage residential development in a balanced and efficient pattern that reduces sprawl, preserves open space, and creates convenient connections to other land uses.

- Policy LU 6-2: Promote compact urban form that provides residential opportunities in close proximity to jobs, services, and transit.
- Housing Element Policy C-3: The City will encourage long-term and permanent affordability of extremely low, very low, low, and moderate income and special needs housing.
- Housing Element Policy C-4: The City will encourage development of new housing to meet a range of income levels, including market-rate housing, and a variety of housing sizes and types.
- Housing Element Goal D-1: Promote Housing Affordability for both Renters and Homeowners
- Housing Element Policy D-5: The City will promote the ability for lower and moderate-income households to become homeowners.

Zoning Ordinance Consistency:

The Downtown Commercial (CD) Zoning District is intended to create, preserve, and enhance the downtown area as the historic retail core of Sebastopol. This District provides for a range of uses, including office, retail, restaurant, service, and other commercial uses, while allowing for residential growth, including mixed-use and affordable housing development, with the intent of increasing the vibrancy of the City's central downtown area, and it is noted that the CD District is not applied to the entire downtown

Required Findings:

Chapter 17.450.030(b) sets forth the required findings of Design Review permits.

In considering an application for design review, the Design Review Board, or the Planning Director, as the case may be, shall determine whether:

- 1. The design of the proposal would be compatible with the neighborhood and with the general visual character of Sebastopol;
- 2. The design provides appropriate transitions and relationships to adjacent properties and the public right-of-way:
- 3. It would not impair the desirability of investment or occupation in the neighborhood;
- 4. The design is internally consistent and harmonious;
- 5. The design is in conformity with any guidelines and standards adopted pursuant to this chapter.

The project will also be subject to the findings set forth in Chapter 8.12.060(D) for tree removal:

Tree Removal Criteria. An application for a tree removal permit may be approved only when at least one of the following conditions is satisfied, and that condition has been verified by the City Arborist. In the case of single-family and duplex properties, upon noticing the tree removal request, the City Arborist shall consider the application and its merits under the requirements of this chapter. For all other applications, the Tree Board shall conduct a public hearing, consider the concerns of the applicant, as well as the value of the tree to the greater community during its review of a tree removal permit, and issue a determination.

- 1. The tree is diseased or structurally unsound and, as a result, is likely to become a significant hazard to life or property within the next two years.
- 2. The tree poses a likely foreseeable threat to life or property which cannot be reasonably mitigated through pruning, root barriers, or other management methods.
- 3. The property owner can demonstrate that there are unreasonably onerous recurring maintenance issues, which are deemed necessary for safety or protection of property. The property owner is responsible for providing documentation to support such a claim.
- 4. A situation exists or is proposed in which structures or improvements, including, but not limited to, building additions, second units, swimming pools, and solar energy systems, such as solar panels, cannot be reasonably designed or altered to avoid the need for tree removal.
- 5. The tree has matured to such an extent that it is determined to be out of scale with adjacent structures and utilities, or with other landscape features.

Analysis:

Design Review

All Design Review projects are subject to the Design Review Guidelines and staff feels that this project meets those guidelines as described in the analysis below:

SITE PLANNING:

Neighborhood context: This project meets this requirement as the design of an attached townhome style is something that blends a residential use within a commercial district. The applicant took the design comments received by the Design Review Board at its preliminary meeting and incorporated those changes to provide a more flowing style that represents Sebastopol.

Circulation and Parking: This project meets the parking requirements as it provides four parking spaces within the garages included on site. The rest of the parking comes from the street parking available on Main Street. The project will also be required to work with the developments to the east as there is a shared driveway easement that serves these parcels. That language will be reviewed and signed off by the City Engineer.

Open space: This project meets this requirement in that it proposes to include a backyard for each townhome unit that those tenants can take care of. It also includes a community rooftop garden on the garage structure. This helps with adding additional plant material on a site that has design challenges and is removing some on site trees.

Grading and Storm Water: This project meets this requirement even though it will require a fair amount of grading work on site. The project still meets the requirement of minimized work to existing topography in that the building is designed in a way that flows with the natural slope of the site. However, there will be grading work to include site retaining walls on the eastern and southern parts of the property.

Trash enclosures: This project will be required to provide trash services for the residents that live within each of the townhomes. Staff has provided the applicant a contact with the local trash authority to work out how they will handle pick up on days of service. As the site is constrained on space, residents might have to wheel trash cans down to Main Street for pick up

if the garbage trucks are not able to service at the garages. The applicant inquired if the project could lose one parking space to accommodate a designated trash can space along Main Street and staff was not comfortable in granting that as other businesses and residences along Main Street are not given that opportunity.

ARCHITECTURE:

Relationship to surrounding architecture: This project meets this requirement in that the design style is a modern take on the attached townhome style housing. The project sits down lower on the site to its neighboring housing developments. From the proposed material boards and renderings, the colors of the project are similar to the direct neighboring housing development.

Massing: The project meets this requirement in that the building flows down the hill as the natural topography moves south on Main Street. The project includes two inset second story patios within the middle houses and two pop out room extensions on the outer. The design has been done in compliance with the building height requirements of the Municipal code.

Elements: The project meets this requirement in that it promotes larger windows to incorporate more natural light as well as solar panels on the larger rooftop area. The proposed building colors are cooler in tone and are similar to the sounding buildings. The addition of the roof top garden also helps out with the natural insulation for the garage units.

LANDSCAPING:

General: This project meets the general landscaping requirements in that it promotes a robust landscape plan that is designed for low to moderate water use along with using as many native plants as possible to Sonoma County and the climate region. The planting plan, as attached plans, maximizes the space on the lot to not have any large unplanted areas.

Environmental Review:

The project is categorically exempt from the requirements of CEQA pursuant to Section 15303(b) which includes A duplex or similar multi-family residential structure, totaling no more than four dwelling units. In urbanized areas, this exemption applies to apartments, duplexes, and similar structures designed for no more than six dwelling units. The Habitat for Humanity four townhome units would be consistent with this exemption as it proposes four attached multi-family residential units and will not create any new environmental impacts as it will be in an already developed area.

City Departmental Comment:

The project was routed to the various City departments on January 24, 2022, and those conditions have been added to Exhibit B Conditions of Approval.

Public Comment:

As this project is less than 10,000 square feet and less than 10 dwelling units the city is not required by the municipal code to send out public notification. However, staff has noticed this project to the Press Democrat informing the public of the date for this meeting.

Recommendation:

If it is the consensus of the Board that the proposed single-family residence is compatible with the site, staff recommends that the application be approved based on the facts, findings, and analysis set forth in this staff report, and subject to the conditions of approval outlined. Alternatively, the Board may find that revisions are necessary, and a continuance is appropriate. Staff recommends that the Board provide direction for redesign to the applicant in the event of a continuance or rationale in the event of a denial.

<u>Attachments</u>: Exhibit A – Findings for Approval Exhibit B – Conditions of Approval Application materials

City Council Resolution and Findings/Conditions for Tentative Map and Use Permit approval

EXHIBIT A RECOMMENDED FINDINGS OF APPROVAL

Habitat For Humanity 333 North Main Street APN 004-670-022, File 2022-006

In considering an application for design review, the Design Review Board, or the Planning Director, as the case may be, shall determine whether:

- 1. The design of the proposal would be compatible with the neighborhood and with the general visual character of Sebastopol;
- a. As conditioned this project will meet this requirement, in that the project incorporates a townhome style design within a commercial downtown district and is comparable to the housing development to the east.
- 2. The design provides appropriate transitions and relationships to adjacent properties and the public right-of-way;
- a. As conditioned this project will meet this requirement with the proposed landscaping plan and new tree plantings.
- 3. It would not impair the desirability of investment or occupation in the neighborhood;
- a. As conditioned this project will meet this requirement as it will increase the desirability of this neighborhood as it proposes to develop a vacant lot to affordable housing.
- 4. The design is internally consistent and harmonious;
 - a. As conditioned this project will meet this requirement.
- 5. The design is in conformity with any guidelines and standards adopted pursuant to this chapter.
- a. As conditioned this project will meet this requirement, in that it meets Design Guideline B.1. as the buildings are related to the street and proper setbacks are provided to reinforce existing street frontages. Design Guideline D.1 as each unit provides a private open space with the inclusion of private back yards as well as front porches.

The project will also be subject to the findings set forth in Chapter 8.12.060(D) for tree removal:

Tree Removal Criteria. An application for a tree removal permit may be approved only when at least one of the following conditions is satisfied, and that condition has been verified by the City Arborist. In the case of single-family and duplex properties, upon noticing the tree removal request, the City Arborist shall consider the application and its merits under the requirements of this chapter. For all other applications, the Tree Board shall conduct a public hearing, consider the concerns of the applicant, as well as the value of the tree to the greater community during its review of a tree removal permit, and issue a determination.

- 1. The tree is diseased or structurally unsound and, as a result, is likely to become a significant hazard to life or property within the next two years.
 - a. Not applicable

- 2. The tree poses a likely foreseeable threat to life or property which cannot be reasonably mitigated through pruning, root barriers, or other management methods.
 - a. Not applicable
- 3. The property owner can demonstrate that there are unreasonably onerous recurring maintenance issues, which are deemed necessary for safety or protection of property. The property owner is responsible for providing documentation to support such a claim.
 - a. Not applicable.
- 4. A situation exists or is proposed in which structures or improvements, including, but not limited to, building additions, second units, swimming pools, and solar energy systems, such as solar panels, cannot be reasonably designed or altered to avoid the need for tree removal.
 - a. The removal of the Cypress trees along the property line are needed as the grading work that is required to be done on site will negatively impact these trees. These trees are also not recognized within the protected tree list of Sebastopol.
- 5. The tree has matured to such an extent that it is determined to be out of scale with adjacent structures and utilities, or with other landscape features.
 - a. Not applicable.

EXHIBIT B RECOMMENDED CONDITIONS OF APPROVAL

Habitat For Humanity
Design Review and Tree Removal Permits
333 North Main Street
APN 004-670-022, File 2022-006

- Plans and elevations shall be in substantial conformance with plans prepared by Jeff Katz, Architect, stamped received on March 10, 2022, and on file at the City of Sebastopol Planning Department, except as modified herein:

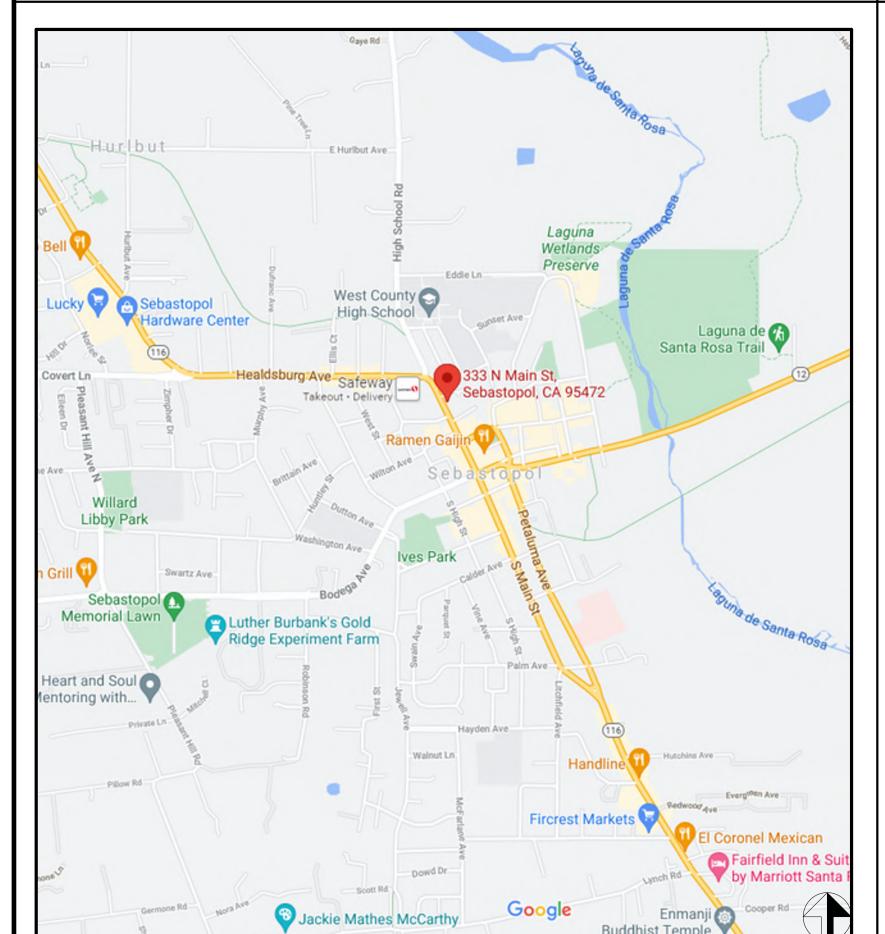
 a.
- 2. All Findings and Conditions from City Council Resolution 2022-6470 shall apply, in addition to these conditions.
- 3. All construction shall conform to the plans date stamped March 10, 2022, unless the design is modified. The applicant shall obtain a Building Permit prior to the commencement of construction activities.
- 4. All work to be done within any street right of way or City utility easement shall require an Encroachment permit.
- 5. Prior to Building Permit issuance, a Grading Permit shall be required.
- 6. A Tree Protection Plan is required, and shall conform to the requirements of SMC 8.12.050.
- 7. A fee of \$75.00 per required replacement tree shall be paid per required tree removed at the time of submittal of the tree removal application or a minimum of two 15-gallon trees shall be planted, and the fee refunded. The final number of replacement trees, and the tree species, shall be six (6) trees, or as otherwise determined by the Tree Board or the City Arborist, as applicable. In any case, the mitigation (number and size of replacement trees) must be related to the significance (size, age, etc.) of the trees that are proposed for removal. On-site replacement trees shall be planted prior to final inspection unless otherwise approved by Planning Staff.

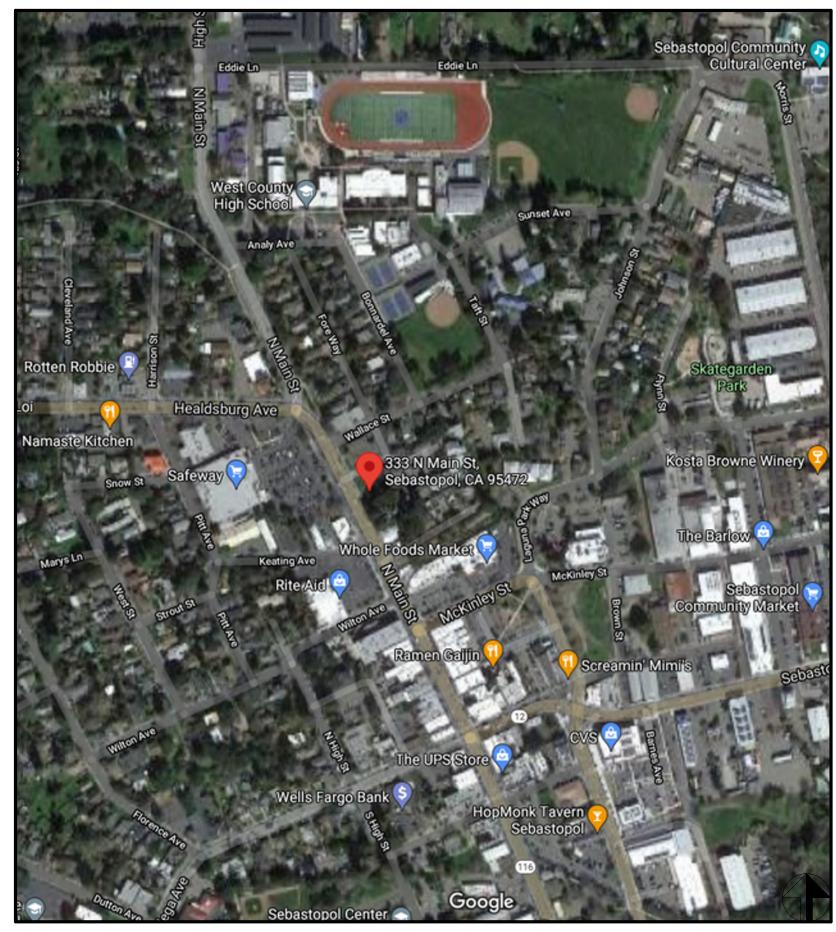
SONOMA COUNTY HABITAT FOR HUMANITY SEBASTOPOL TOWNHOUSES

333 NORTH MAIN STREET, SEBASTOPOL, CA 95472



LOCATION MAP VICINITY MAP





HABITAT FOR HUMANITY OF SONOMA COUNTY OWNER: 1201 PINER ROAD, SUITE 500 SANTA ROSA, CA 95402 CITY OF SEBASTOPOL PLANNING DEPARTMENT GOVERNING AGENCY 7120 BODEGA AVENUE SEBASTOPOL, CA 95472 CITY OF SEBASTOPOL ZONING ORDINANCE **GOVERNING CODES:** 2019 CALIFORNIA BUILDING CODE THE PROJECT AT 333 NORTH MAIN STREET CONSISTS OF **SCOPE OF WORK:** OWNHOUSE. THE GARAGES WILL BE ACCESSED FROM THE PROPERTY. THE SITE IMPROVEMENTS WILL INCLUDE A RETAINING WALL, GRADING, LANDSCAPING, PATIOS, WALKWAYS AND UTILITIES. THE TOWNHOUSES WILL BE PRIVATELY OWNED SINGLE FAMILY RESIDENTIAL, R-3 PER CRC <u>GROUP:</u> **CONSTRUCTION TYPE: ALLOWABLE BLDG AREA:** RESIDENTIAL, R-3 PER CRC UNLIMITED FIRST FLOOR 3,924 S.F. **ACTUAL BLDG AREA:** SECOND FLOOR TOTAL BUILDING AREA FLOOR AREA RATIO: FLOOR AREA RATIO WITH EASEMENT AREAS DEDUCTED: **ZONING:** 7,286 S.F. **SITE AREA:** 5,994 S.F. SITE AREA WITH EASEMENT AREAS DEDUCTED: LOT COVERAGE: **NUMBER OF STORIES:** 40 FT MAX BUILDING HEIGHT ALLOWED: <u>ACTUAL BUILDING HEIGHT:</u> PARKING REQUIRED: 8 SPACES 4 SPACES **PARKING PROVIDED:** FRONT - 0 FT REQUIRED SETBACKS (PRIMARY BUILDING): SIDE - 0 FT

REQUIRED SETBACKS (ACCESSORY BUILDING

PROPOSED SETBACKS (PRIMARY BUILDING):

PROPOSED SETBACKS (ACCESSORY BUILDING)

PROJECT DATA

333 NORTH MAIN STREET

SEBASTOPOL, CA 95472

004-670-022000

PROJECT ADDRESS:

ASSESSOR'S PARCEL NO.

NOT FOR CONSTRUCTION



PROJECT:

SONOMA COUNTY HABITAT FOR HUMANITY SEBASTOPOL TOWNHOUSES

333 NORTH MAIN STREET SEBASTOPOL, CA 95472



SHEET INDEX

PROJECT TEAM

LEGAL DESCRIPTION

PARCEL: 004-670-022000

ARCHITECTURE

200 E STREET

REAR - 5 FT FRONT - 0 FT

SIDE - 0 FT REAR - 3 FT

FRONT - 5 FT

SIDE - 1.5 FT REAR - 9 FT

SIDE - 5 FT REAR - 16.5 FT FRONT - 5 FT JEFF KATZ ARCHITECTURE

SANTA ROSA, CA 95404

Contact: Jeff Katz, AIA jeff@jeffkatzarchitecture.com

(707) 544-3920 / (707) 544-2514 (FAX)

Description T-1 TITLE SHEET C1.00 SITE PLAN C1.0 PROJECT INFO OVERALL SITE PLAN PRELIMINARY GRADING, DRAINAGE, & UTILITY PLAN SITE SECTIONS C3.0 DETAILS PRELIMINARY LANDSCAPE PLAN A1.1 SITE PLAN A1.2 EXISTING SITE PHOTOGRAPHS FIRST AND SECOND FLOOR PLANS ENLARGED PLANS A2.3 ROOF PLAN EXTERIOR ELEVATIONS SCHEMATIC RENDERINGS **BUILDING SECTIONS**

DESIGN REVIEW 10/15/2

DESIGN REVIEW 01/10/22

Description:

PLANNING

RESUBMITTAL

REVIEW

CONCEPTUAL

NOT FOR CONSTRUCTION

Project Number: 210401

Approved By: JK

Checked By: JB

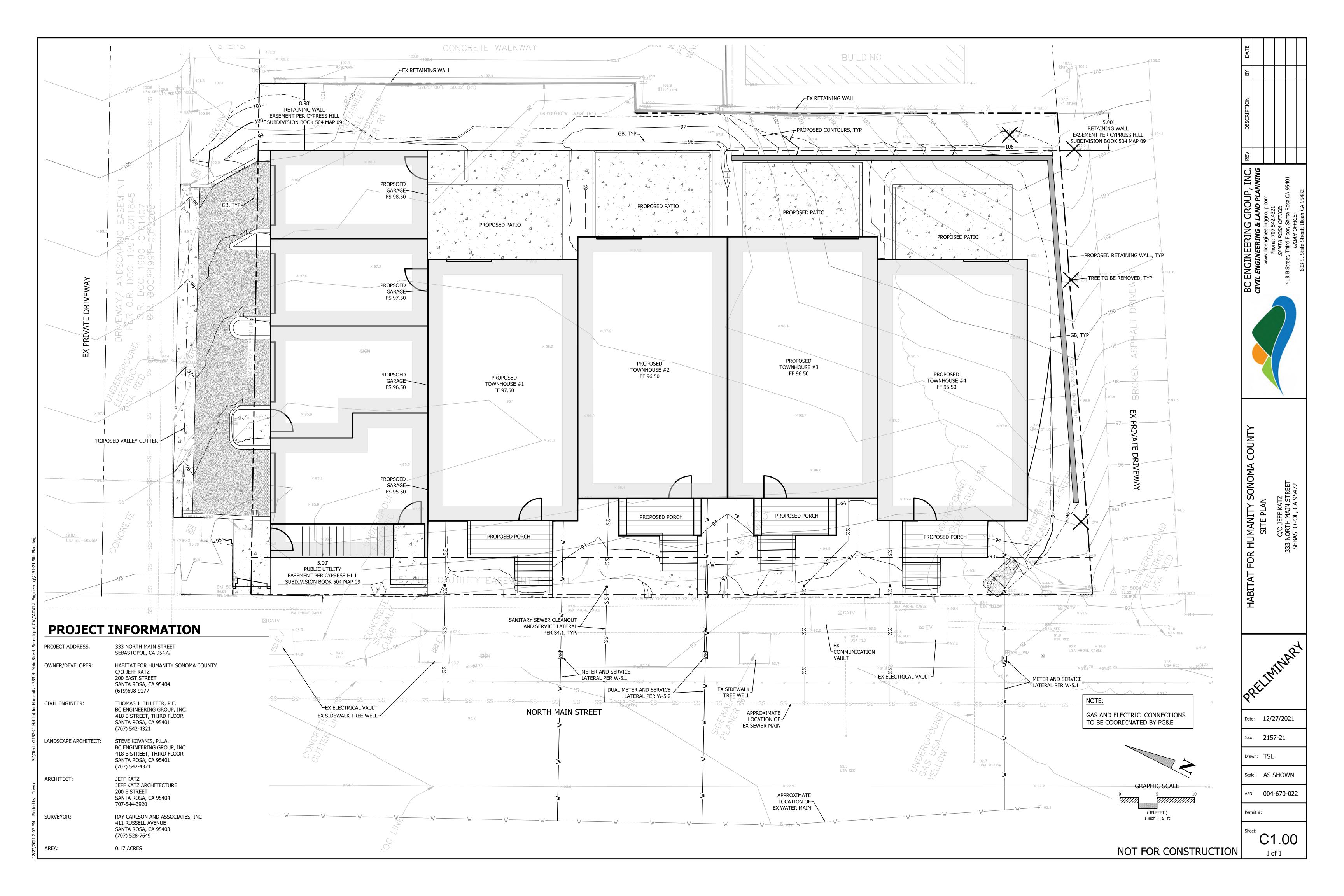
Drawn By: SC

Sheet Title:

TITLE SHEET

SHEET NUMBER:

T-1



PROJECT INFORMATION

PROJECT ADDRESS: 333 NORTH MAIN STREET SEBASTOPOL, CA 95472

HABITAT FOR HUMANITY SONOMA COUNTY OWNER/DEVELOPER:

> SANTA ROSA, CA 95404 (619)698-9177

CIVIL ENGINEER: BC ENGINEERING GROUP, INC. 418 B STREET, THIRD FLOOR

SANTA ROSA, CA 95401 (707) 542-4321

LANDSCAPE ARCHITECT: BC ENGINEERING GROUP, INC. 418 B STREET, THIRD FLOOR

> SANTA ROSA, CA 95401 (707) 542-4321 JEFF KATZ ARCHITECTURE

200 E STREET SANTA ROSA, CA 95404

SURVEYOR: RAY CARLSON AND ASSOCIATES, INC

411 RUSSELL AVENUE SANTA ROSA, CA 95403 (707) 528-7649

AREA: 0.17 ACRES

PRELIMINARY EARTHWORK SUMMARY

CUT = 560 CYFILL = 20 CYNET = 540 CY (CUT/FILL)

ARCHITECT:

EXACT SHRINKAGE, CONSOLIDATION AND SUBSIDENCE FACTORS AND LOSSES DUE TO CLEARING ACCORDING TO THESE FACTORS. CONTRACTOR SHALL CONFIRM EXISTING TOPOGRAPHY, SHALL REVIEW THE SITE AND THE GEOTECHNICAL REPORT(S), AND SHALL PERFORM AN INDEPENDENT QUANTITY TAKEOFF AND BID ACCORDINGLY

PURPOSE STATEMENT

THE PURPOSE OF THIS PROJECT IS TO PROVIDE PRELIMINARY GRADING AND DRAINAGE IMPROVEMENTS FOR NEW RESIDENTIAL UNITS AND ASSOCIATED GARAGES TO SUPPORT A DESIGN REVIEW SUBMITTAL.

SURVEY NOTE

ASSUMED ELEVATION: 94.89 FEET CONTOUR INTERVAL = 1 FOOT

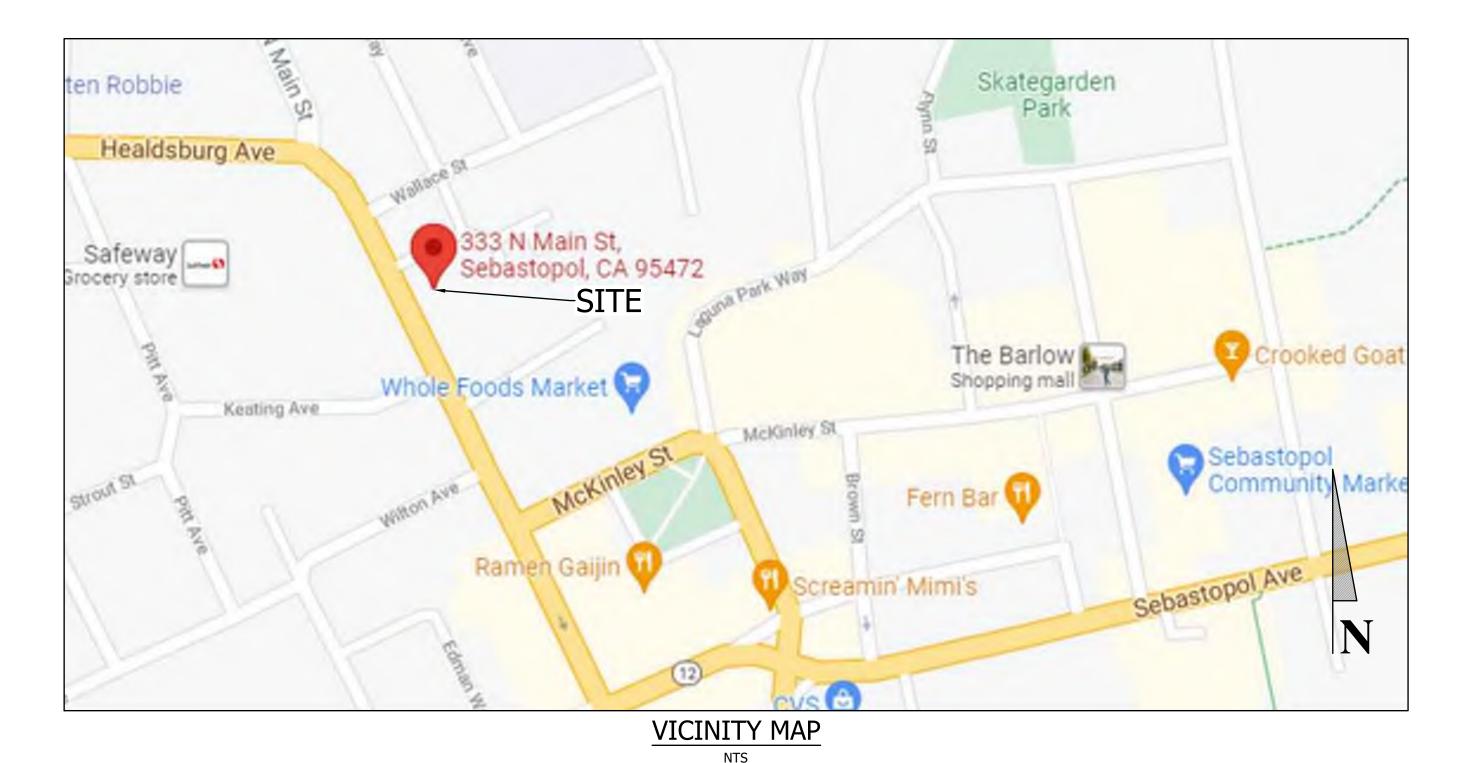
LEGEND

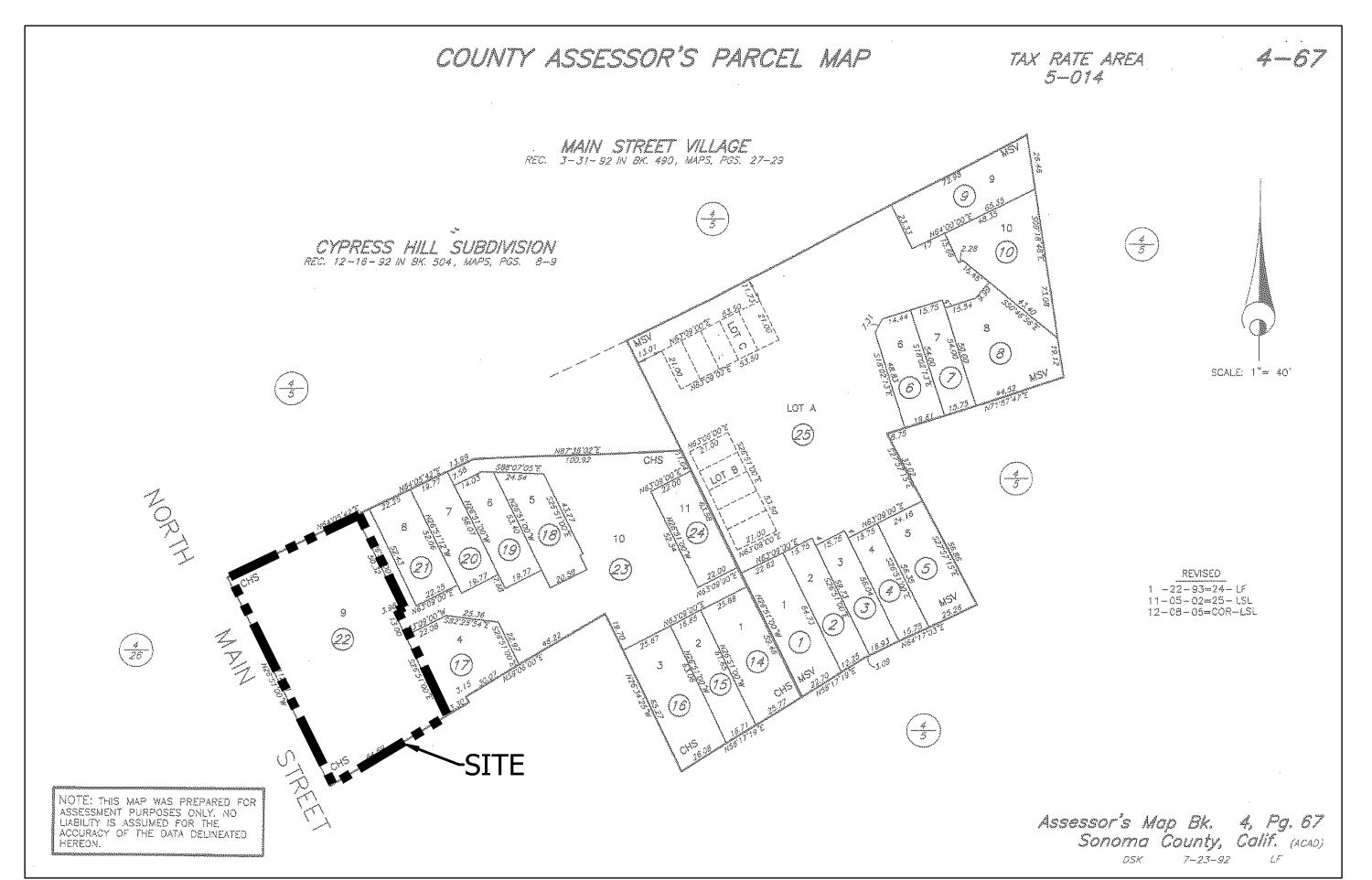
	EXISTING	PROPOSED	DEFINITION
ρν			PROPERTY LINE
oje Je			ROAD CENTERLINE
ect Ir			
1 Proj	E	———E———	ELECTRICAL (UNDERGROUND)
57-2	——————————————————————————————————————	——————————————————————————————————————	ELECTRICAL (OVERHEAD WIRE)
ng/21	——— GAS ———	——— GAS ———	GAS LINE
neeri	5		GATE VALVE
Engi	HOH	Юн	HYDRANT
GŸ		<u> </u>	PIPE CAP
CAL	<i></i>	<u> </u>	POINT OF COORDINATION
ار ان	22		SANITARY SEWER PIPE
astop			STORM WATER DRAIN PIPE
, Sep	·	*	STREET LIGHT
treet			SUB-DRAIN
- 333 N. Main Street, Sebastopol, CA\CAD\Civil Engineering\2157-21 Project Info.dwg	W		WATER LINE
S.			
/ - 33			BUILDING OVERHEAD
Janit			DAYLIGHT LINE
57-21 Habitat for Humanity			DRAINAGE SWALE FLOW LINE
tat fo			EDGE OF PAVEMENT
Habi	X		FENCE
57-21		· /· /· /· /· /· /· /· /· /· /· /· /· /·	
			FIBER ROLL
S:\Clients\21			GRADE BREAK
Si			LIMITS OF DISTURBANCE
			RETAINING WALL
,			ROADSIDE SIGN SAWCUT
Trevor		×	TREE TO BE REMOVED
			TALL TO DE REPIONED
Plotted by		4 4 4 4 4 4	CONCRETE
		4 4 4 4	
2:08 PM			
1 2			

ROCK DISSIPATER/RIP RAP

PRELIMINARY GRADING AND DRAINAGE DRAWINGS FOR HABITAT FOR HUMANITY SONOMA COUNTY

333 NORTH MAIN STREET **SEBASTOPOL, CA 95472** APN: 004-670-022





ASSESSORS PARCEL MAP

SHEET INDEX

PROJECT INFO

OVERALL SITE PLAN PRELIMINARY GRADING, DRAINAGE, & UTILITY PLAN

SITE SECTIONS C3.0 **DETAILS**

ABBREVIATIONS

& @	AND AT	HP HT	HIGH POINT HEIGHT
<u>-</u>	CENTERLINE	HWY	HIGHWAY
	DEGREE	ID	INSIDE DIAMETER
)	DIAMETER NUMBER	IG IN	INVERT GRADE INCH
‡ /	PARALLEL	INT	INCH INTERIOR
ó	PERCENT	INV	INVERT
-	PERPENDICULAR	IJ	"I" JOIST
:	PLUS OR MINUS	JST	JOIST
AB AC	AGGREGATE BASE ASPHALT CONCRETE	JT L	JOINT TRENCH LENGTH
ND	AREA DRAIN	L LAT	LATERAL
ADDL	ADDITIONAL	LF	LINEAL FOOT
\FF	ABOVE FINISHED FLOOR	LGW	LIMITS OF GRADING WORK
AG	AGGREGATE	MAX	MAXIMUM
ALT ANCH	ALTERNATE ANCHOR	ME MIN	MATCH EXISTING MINIMUM
APN	ASSESSOR'S PARCEL NUMBER	MISC	MISCELLANEOUS
APPROX	APPROXIMATE	MO	MASONRY OPENING
ARCH	ARCHITECT / ARCHITECTURAL	MUTCD	MANUAL ON UNIFORM TRAFFIC CONTROL DE
AVG	AVERAGE	(N)	NEW
BC BD	BEGIN CURVE BELOW DECK	NTS OC	NOT TO SCALE ON CENTER
FF	BELOW FINISHED FLOOR	OD	OUTSIDE DIAMETER OF OUTSIDE FACE
LDG	BUILDING	OH	OVERHEAD
BLK	BLOCK	OPNG	OPENING
SLKG	BLOCKING	OPP	OPPOSITE
BM BOF	BENCHMARK BOTTOM OF FOOTING	ORIG (P)	ORIGINAL PROPOSED
BOT	BOTTOM	PCC	POINT OF COMPOUND CURVE
RG	BEARING	PL	PROPERTY LINE
SL	BUILDING SETBACK LINE	POC	POINT OF CURVATURE
T	BEGIN TRANSITION	PRC	POINT OF RETURN CURVE
TWN W	BETWEEN BOTTOM OF WALL	PUE PVC	PUBLIC UTILITY EASEMENT POLYVINYLCLORIDE
CIP	CAST IN PLACE	PVMT	PAVEMENT
B	CATCH BASIN	R or RAD	RADIUS
CBC	CALIFORNIA BUILDING CODE	RC	RELATIVE COMPACTION
CL	CENTERLINE	REF	REFERENCE
CLR CMU	CLEAR CONCRETE MASONRY UNIT	REINF	REINFORCING
CONC	CONCRETE	REQD RO	REQUIRED ROUGH OPENING
CONN	CONNECTION	ROW	RIGHT OF WAY
CONST	CONSTRUCTION	RT	RIGHT
CONT	CONTINUOUS	RWD	REDWOOD
CPC CPP	CALIFORNIA PLUMING CODE	S	SLOPE
CRC	CORRUGATED PLASTIC PIPE CALIFORNIA RESIDENTIAL CODE	SAD SB	SEE ARCHITECTURAL DRAWINGS SOLID BLOCK
TR	CENTER	SC	SPIRAL CURVE
Υ	CUBIC YARD	SCD	SEE CIVIL DRAWINGS
)	DEPTH	SCH	SCHEDULE
)BL)I	DOUBLE DROP INLET	SD	STORM DRAIN
)IA	DROP INLET DIAMETER	SDCO SDE	STORM DRAIN CLEANOUT STORM DRAIN EASEMENT
DIAG	DIAGONAL	SDMH	STORM DRAIN MANHOLE
MI	DIMENSION	SED	SEE ELECTRICAL DRAWINGS
DIST	DISTANCE	SF	SQUARE FEET
L	DAYLIGHT	SG	SUBGRADE
oN oS	DOWN DOWNSPOUT	SHT SHTG	SHEET SHEATHING
) WG	DRAWING	SIM	SIMILAR
Α	EACH	SLAD	SEE LANDSCAPE ARCHITECTS' DRAWINGS
C	END CURVE	SMD	SEE MECHANICAL DRAWINGS
E	EACH END	SO	SIDE OPENING
F G	EACH FACE EXISTING GROUND	SPEC SPD	SPECIFICATION SEE PLUMBING DRAWINGS
L or ELEV	ELEVATION	SQ	SQUARE
LEC	ELECTRICAL	SS	SANITARY SEWER
:N	EDGE NAILING	SSCO	SANITARY SEWER CLEANOUT
:P :∩DT	EDGE OF PAVEMENT	SSMH	SANITARY SEWER MANHOLE
EQPT EQ	EQUIPMENT EQUAL	STA STD	STATION STANDARD
.Q :S	EACH SIDE	STRUC	STRUCTURAL
SMT	EASEMENT	SWE	SIDEWALK EASEMENT
T	END TRANSITION	SYM	SYMMETRICAL
EW (E)	EACH WAY	T&B	TOP AND BOTTOM
EX or (E) EXC	EXISTING EXCAVATION / EXCAVATE	TB TC	TOP OF BANK TOP OF CONCRETE
EXT	EXTERIOR	TCC	TOP OF CONCRETE CURB
-C	FACE OF CURB	TD	TRENCH DRAIN
-D	FLOOR DRAIN	TG	TOP OF GRATE
-DN	FOUNDATION	THK	THICK
F G	FINISH FLOOR	TOF	TOP OF STEEL / TOP OF STRUCTURE
G IN	FINISH GRADE FINISH	TOS TOT	TOP OF STEEL / TOP OF STRUCTURE TOTAL
-L	FLOWLINE	TP	TOTAL TOP OF PAVEMENT
-LR	FLOOR	TW	TOP OF WALL
- O	FACE OF	TYP	TYPICAL
-OW	FACE OF WALL	UNO	UNLESS NOTED OTHERWISE
S T	FINISHED SURFACE	VC VEDT	VERTICAL VERTICAL
-T GB	FOOT / FEET GRADE BREAK OR GRAVEL BASIN	VERT VIF	VERTICAL VERIFY IN FIELD
GR	GRADE BREAK OK GRAVEE BASIN GRATE	W	WATER / WIDTH
GRD	GRADE	W/	WITH
GRND	GROUND	W/O	WITHOUT
HDPE	HIGH DENSITY POLYETHYLENE HORIZONTAL	YD, YDS Z	YARD, YARDS DITCH SIDE SLOPE
HORIZ		-	

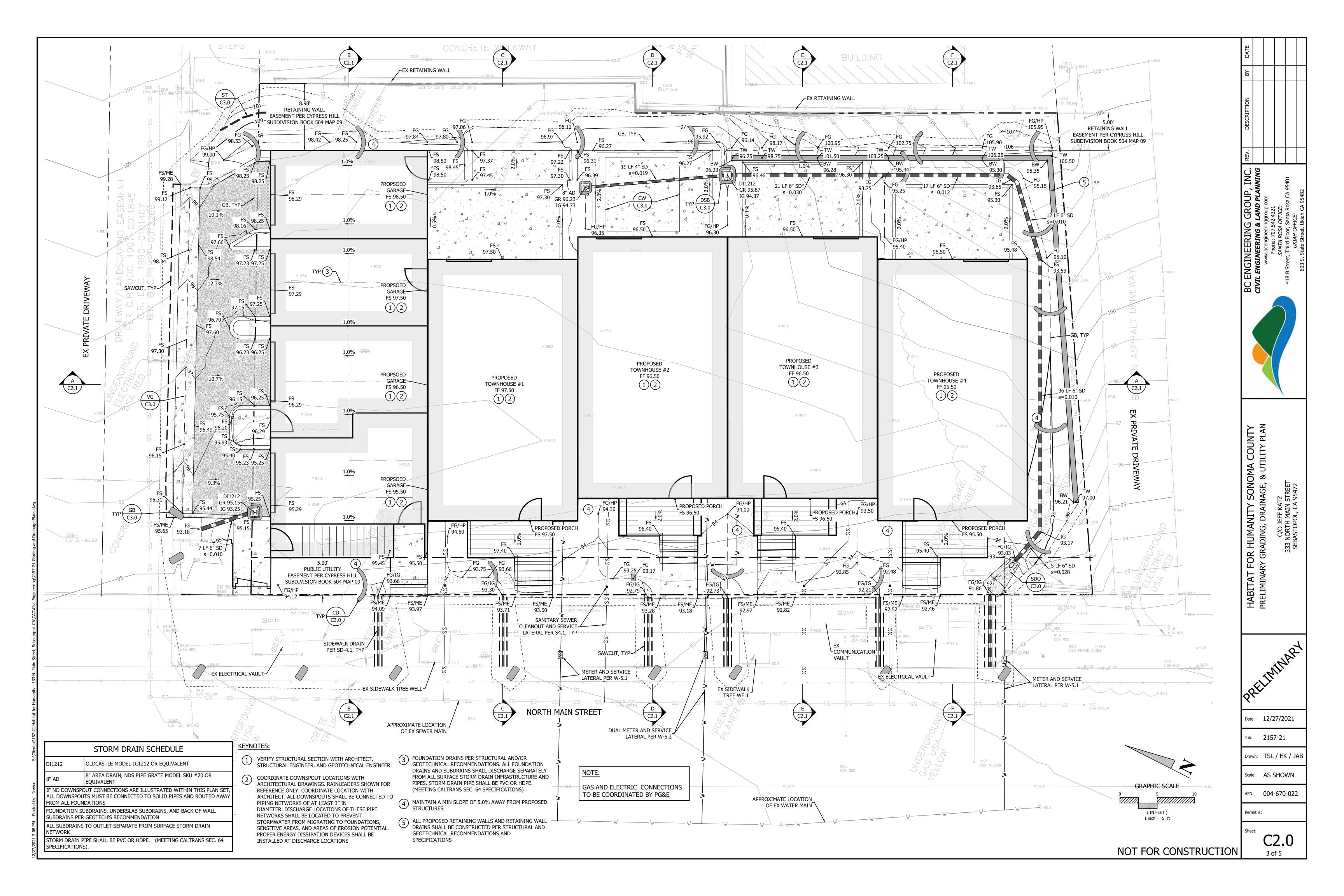
HABITAT FOR HUMANITY SONOMA PROJECT INFO

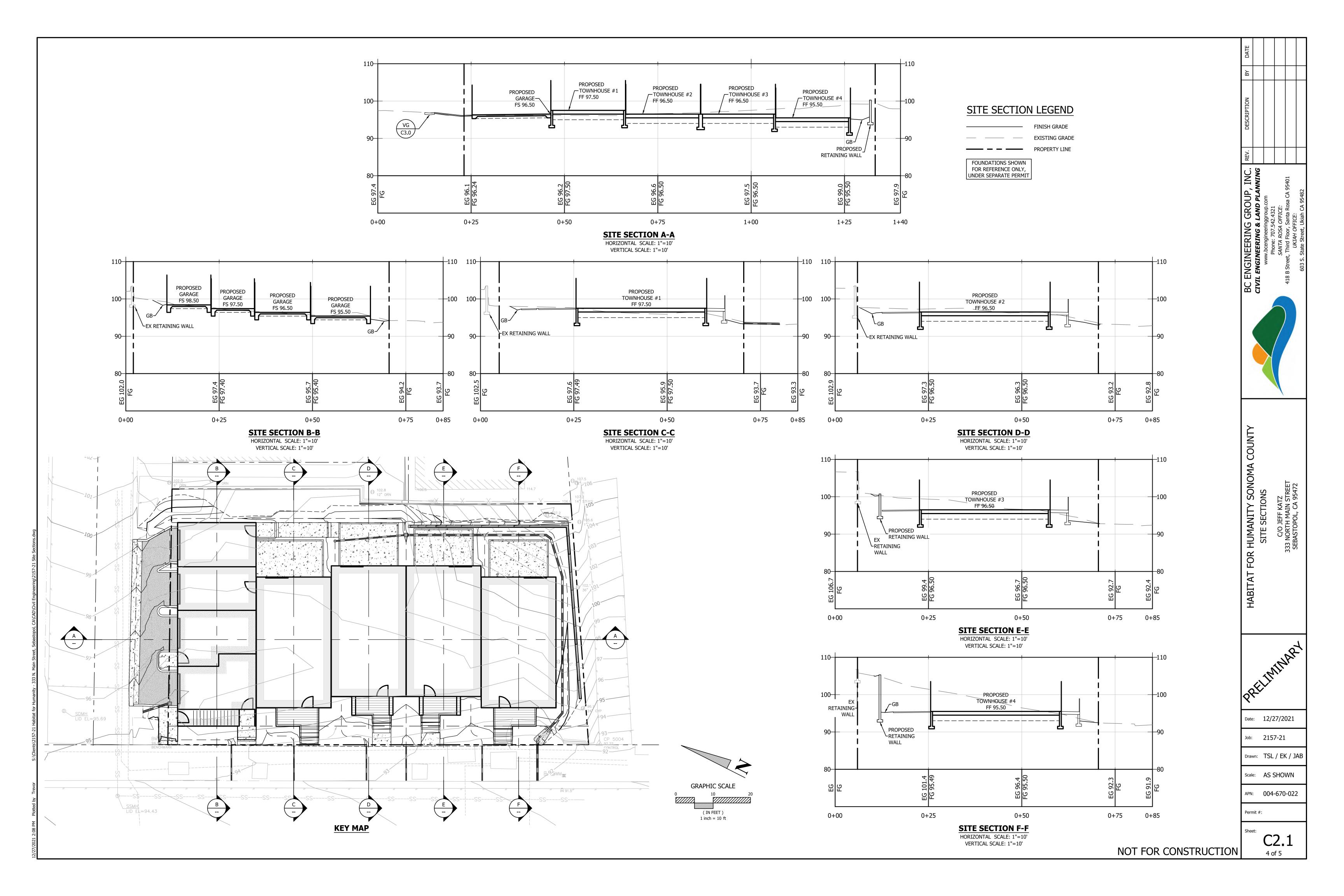
Date: 12/27/2021 Job: 2157-21

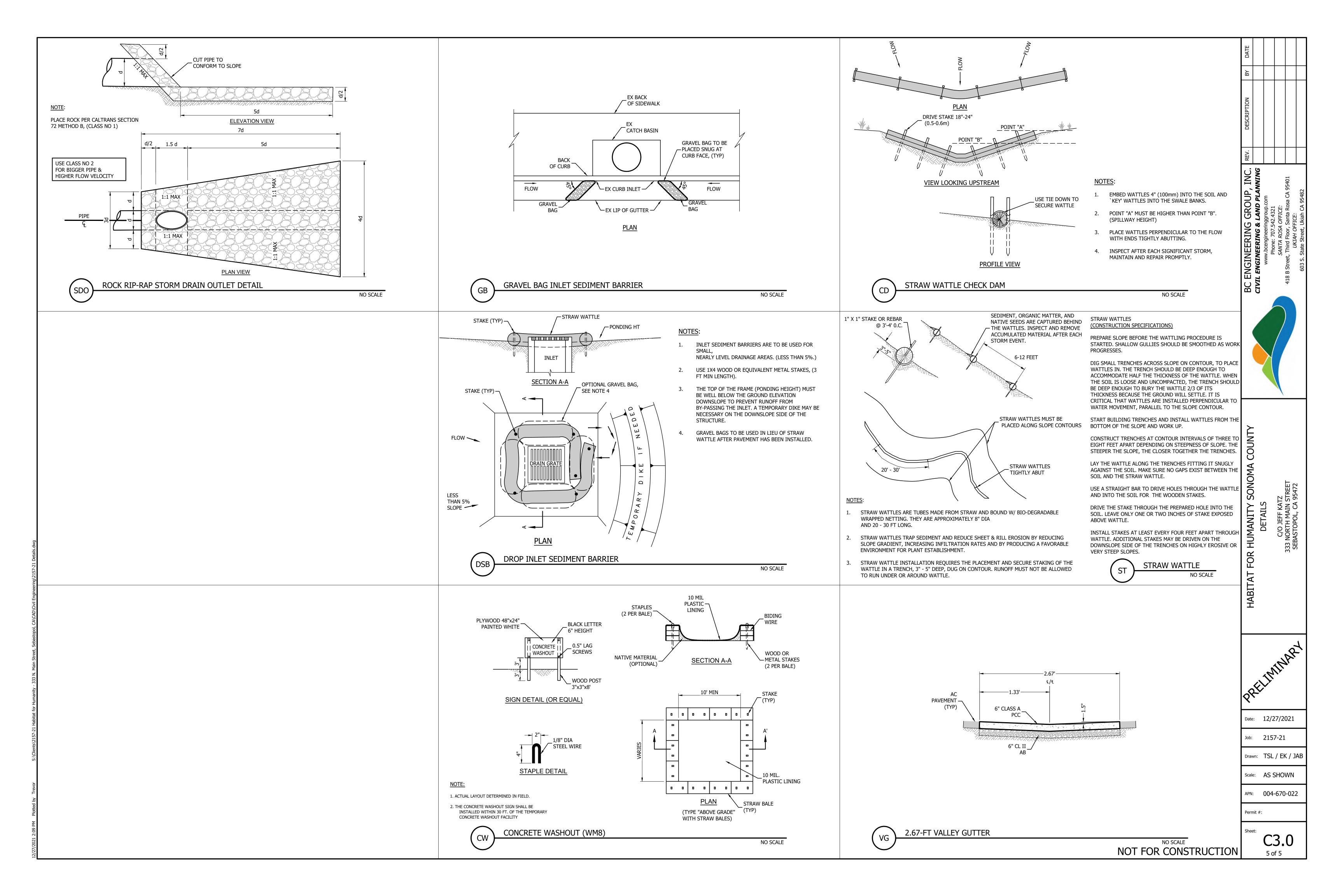
Drawn: TSL / EK / JAE Scale: AS SHOWN

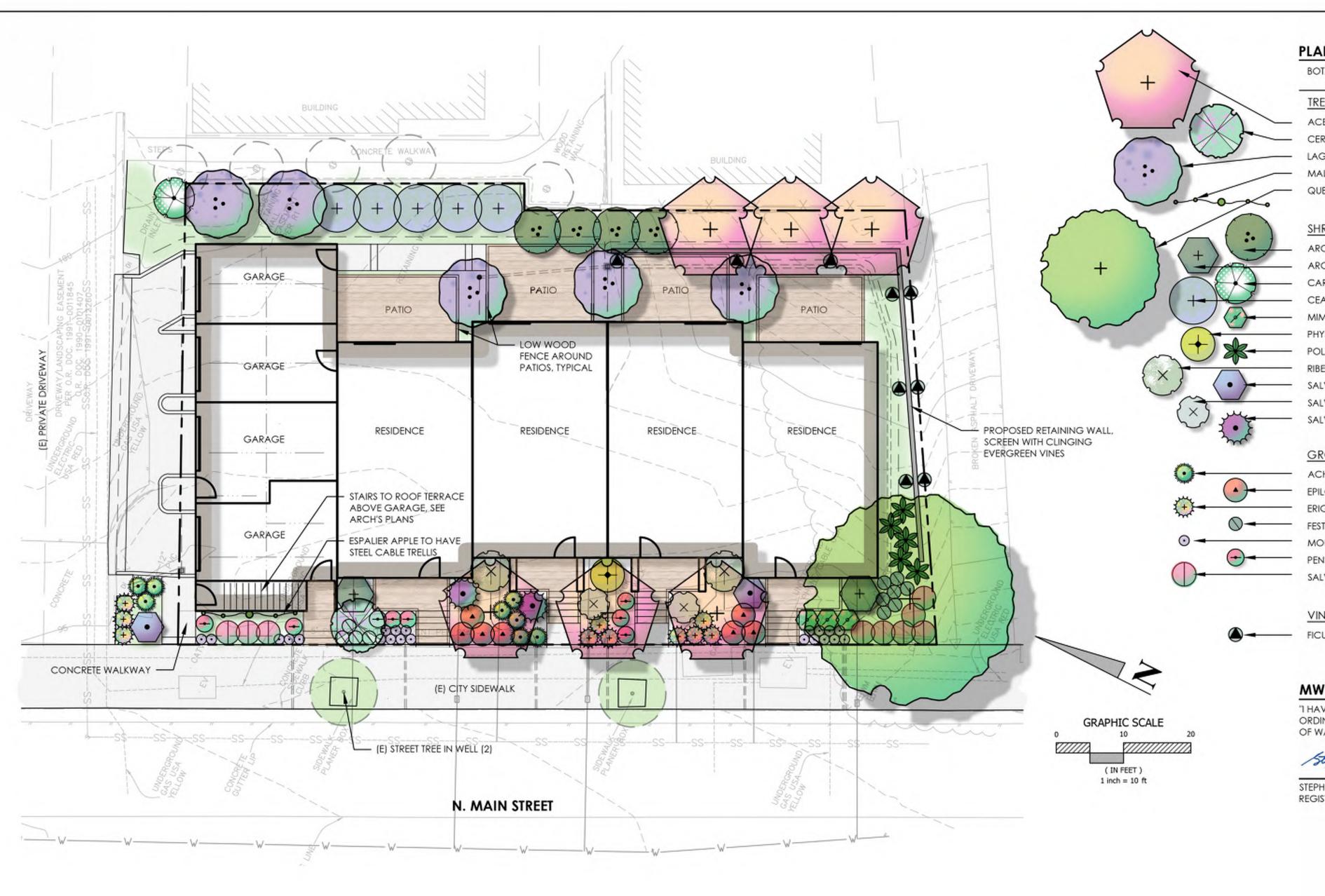
APN: 004-670-022











PLANTING LEGEND

BOTANICAL NAME / COMMON NAME	WUCOLS	CONTAINER SIZE	GROWTH RATE	SIZE IN 3-5 YRS (HxW)	MATURE SIZE (HXW)	QTY.	COMMENTS
TREES							
ACER R. 'ARMSTRONG' / 'ARMSTRONG' RED MAPLE	М	24" BOX	FAST	24'x 8'	60'x15	6	STANDARD TREE FORM
CERCIS OCCIDENTALIS / WESTERN REDBUD	VL	15 GAL	MODERATE		12'x12"	1	MULTI-TRUNK FORM
LAGERSTROEMIA 'CATAWBA' / 'CATAWBA' CRAPE MYRTLE	L	24" BOX	MODERATE	10'x8"	15'x10'	5	STANDARD TREE FORM
MALUS 'GRAVENSTEIN' / GRAVENSTEIN APPLE	М	BARE ROOT	MODERATE	6'x10'	6'x10'	1	ESPALIER ON WALL
QUERCUS KELLOGGII / BLACK OAK	L	24" BOX	MODERATE	18'x10'	60'x40'	1	STANDARD TREE FORM
SHRUBS							
ARCTOSTAPHYLOS 'AUSTIN GRIFFITHS' / MANZANITA	L	15 GAL	FAST	4'x8'	6'x12'	4	6' O.C. SPACING
ARCTOSTAPHYLOS 'HOWARD MCMINN' / MANZANITA	L	5 GAL	FAST	4'x4'	6'x6'	2	6' O.C. SPACING
CARPINTERIA CALIFORNICA / BUSH ANEMONE	М	5 GAL	MODERATE	4'x3'	7'x5'	1	5' O.C. SPACING
CEANOTHUS 'CONCHA' / 'CONCHA' CA LILAC	L	5 GAL	FAST	6'x6'	8'x10'	5	6' O.C. SPACING
MIMULUS AURANTIACUS / STICKY MONKEYFLOWER	L	5 GAL	FAST	3'x3'	3'x3'	3	3' O.C. SPACING
PHYSOCARPUS ' DART'S GOLD' / NINEBARK	L	5 GAL	MODERATE	5'x5'	5'x5'	1	5' O.C. SPACING
POLYSTICHUM MUNITUM / WESTERN SWORD FERN	М	5 GAL	MODERATE	3'x3'	4'x6'	5	4' O.C. SPACING
RIBES "WHITE ICICLE" / "WHITE ICICLE" FLOWERING CURRANT	L	5 GAL	MODERATE	4'x3'	8'x6'	2	6' O.C. SPACING
SALVIA 'ALLEN CHICKERING' / 'ALLEN CHICKERING' SAGE	L	5 GAL	FAST	4'x4'	5'x5'	2	6' O.C. SPACING
SALVIA APIANA / WHITE SAGE	L	5 GAL	FAST	4'x4'	4'x5'	2	5' O.C. SPACING
SALVIA L. 'MIDNIGHT' / MEXICAN SAGE	L	5 GAL	FAST	3'X4'	4'X6'	2	5" O.C. SPACING
GROUNDCOVERS & PERENNIALS							
ACHILLEA 'MOONSHINE' / 'MOONSHINE' YARROW	L	1 GAL	FAST	18'x3'	18'x3'	8	3' O.C. SPACING
EPILOBIUM 'EVERETTE'S CHOICE' / CA FUCHSIA	L	1 GAL	FAST	1'x4'	1'x4'	7	3' O.C. SPACING
ERIGERON G. 'WAYNE RODERICK' / 'WAYNE RODERICK' DAISY	L	1 GAL	FAST	1'x3'	1'x3'	10	3' O.C. SPACING
FESTUCA CALIFORNICA / CA FESCUE	L	1 GAL	FAST	2'x2'	2'x2'	11	2' O.C. SPACING
MONARDELLA 'RUSSIAN RIVER' / COYOTE MINT	L	1 GAL	FAST	18"x18"	18"x18"	21	1.5' O.C. SPACING
PENSTEMON 'FIREBIRD' / 'FIREBIRD' BEARDTONGUE	М	1 GAL	FAST	2'x3'	2'x3'	8	2.5' O.C. SPACING
SALVIA SPATHACEA/ HUMMINGBIRD SAGE	L	1 GAL	FAST	1'X3'	1'X5'	9	3' O.C. SPACING
VINES							
FICUS PUMILA / CREEPING FIG	М	5 GAL	FAST	6"X12'	6"X12'	9	3' O.C. SPACING

MWELO STATEMENT

"I HAVE COMPLIED WITH THE CRITERIA OF THE ORDINANCE AND APPLIED THEM FOR THE EFFICIENT USE OF WATER IN THE LANDSCAPE PLAN"

Stylun A. Kovanis

STEPHEN A. KOVANIS REGISTERED LANDSCAPE ARCHITECT #6197

LANDSCAPE AND IRRIGATION CONCEPT STATEMENT

THE PLANT MATERIALS HAVE BEEN CHOSEN TO PROVIDE YEAR-ROUND INTEREST THROUGH COLOR, TEXTURE AND SCENT AND HAVE BEEN PLACED TO ACCENTUATE THE ARCHITECTURE, SITE FEATURES, AND ADJACENT PROPERTIES, THE MAJORITY OF PLANTS ARE CALIFORNIA NATIVES AND WELL ACCLIMATED TO SEBASTOPOL'S SOIL TYPE AND CLIMATE CONDITIONS. THE DIVERSE PLANT PALETTE WILL INCREASE RESILIENCE AND PROVIDE AN ABUNDANCE OF VISUAL INTEREST FOR RESIDENTS AND PASSERS-BY ALIKE. THE FRONT YARDS OF THE INDIVIDUAL RESIDENTIAL UNITS HAVE BEEN DESIGNED COLLECTIVELY TO MAXIMIZE THE OVERALL VISUAL IMPACT ON NORTH MAIN STREET.

A NEW IRRIGATION SYSTEM SHALL BE DESIGNED AND INSTALLED FOR THE PROPOSED LANDSCAPING AND SHALL UTILIZE THE LATEST PRODUCTS AND TECHNOLOGY FOR WATER USE EFFICIENCY. TREES SHALL BE IRRIGATED SEPARATELY FROM THE REST OF THE LANDSCAPING, IRRIGATION SYSTEM COMPONENTS SHALL INCLUDE: LOW VOLUME DRIP IRRIGATION; AN AUTOMATIC WEATHER BASED CONTROLLER WITH WEATHER SENSOR FOR WEATHER-BASED PROGRAM ADJUSTMENTS; A SUBMETER; BACKFLOW PREVENTION DEVICE; AND SHUT OFF VALVES.

PRELIMINARY WATER BUDGET CALCULATIONS

Reference Evapotranspiration (ETo) 42.0

WATER EFFICIENT LANDSCAPE WORKSHEET This worksheet is filled out by the project applicant and it is a required element of the Landscape Documentation Package.

Plant Irrigation Factor (PF) Method^b Irrigation Efficiency Estimated Total (PF/IE) Water Use (ETWU)* Area (sq. ft.) (IE)⁶ Regular Landscape Areas 0.81 0.2 drip 0.25 1,240 310 0.49 1,590 482 (A)

0.75 for spray head

0.81 for drip

Moderate H2o 0.4 drip 0.81 Special Landscape Areas ETWU Total 12,552 ^dETWU (Annual Gallons Required) = *Hydrozone #/Planting Description ^bIrrigation Method Errigation Efficiency

overhead spray

E.g 1.) front lawn or drip 2.) low water use plantings medium water use planting *MAWA (Annual Gallons Allowed) = (Eto) (0.62) [(ETAF x LA) + ((1-ETAF) x SLA)) where 0.62 is a conversion factor that converts acre-inches per acre per year to gallons per square foot per

inches per acre per year to gallons per square foot per

Eto x 0.62 x ETAF x Area

where 0.62 is a conversion

factor that converts acre-

Low = 42.0 (0.62) [0.55 * 1240]) = 17,760 gal Moderate = 42.0 (0.62) [0.55 * 350]) = 5,013 gal year, LA is the total landscape area in square feet, SLA MAWA = 22,773 gal and ETAF is .55 for residential areas and 0.45 for non-

residential areas.

1590 B+A = 0.30

is the total special landscape area in square feet,

All Landscape Areas Total ETAF x Area = 482+0 Total Area (A+C) = 1590+0 (B+D) ÷ (A+C) = 0.30

Regular Landscape Areas Total ETAF x Area 482 Total Area Average ETAF

Average ETAF for Regular Landscape Areas must be 0.55 or below for residential areas, and 0.45 or below for non-residential areas.

PRELIMINARY LANDSCAPE

Stephen A. Kovanis PLA 6197 Exp. 6/30/23 Date: 12/27/2021

Job: 2157-21

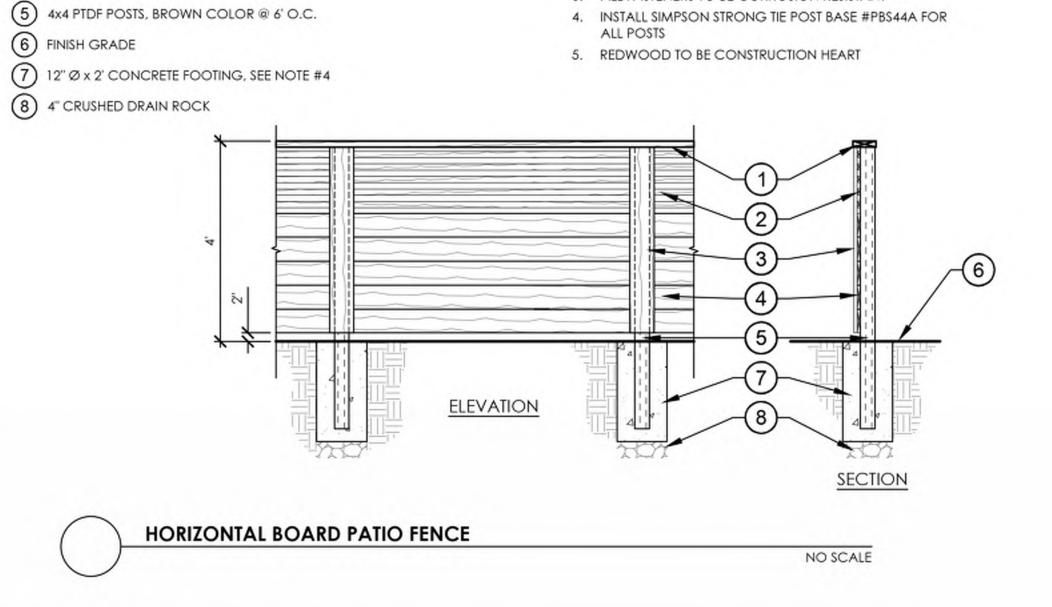
Drawn: SK

Scale: AS SHOWN

APN: 004-670-022

Permit #:

NOT FOR CONSTRUCTION 1 of 1



NOTES:

STAIN & SEAL FENCE WITH OLYMPIC WATERGUARD

APPROVED EQUAL. PROVIDE SAMPLE FOR

ALL FASTENERS TO BE CORROSION RESISTANT

GAPS BETWEEN FENCE BOARDS

TRANSPARENT STAIN, MAPLE BROWN COLOR, OR

2. PROVIDE 1-1/2" GAPS BETWEEN TRELLIS BOARDS, 1/4"

ACCEPTANCE BY OWNER PRIOR TO STAINING FENCE

KEY:

1 2x6 REDWOOD CAP

2 1x2 REDWOOD TRELLIS

4) 1x6 REDWOOD FENCE BOARD

3 1x6 REDWOOD FENCE BOARD INSTALLED OVER POSTS

NOT FOR CONSTRUCTION



PROJECT:

SONOMA COUNTY
HABITAT FOR HUMANITY
SEBASTOPOL
TOWNHOUSES

333 NORTH MAIN STREET SEBASTOPOL, CA 95472



Description: Date:

CONCEPTUAL 07/16/21 PLANNING

REVIEW DESIGN REVIEW 10/15/21

DESIGN REVIEW 01/10/22 RESUBMITTAL

> NOT FOR CONSTRUCTION

Project Number: 210401
Approved By: JK

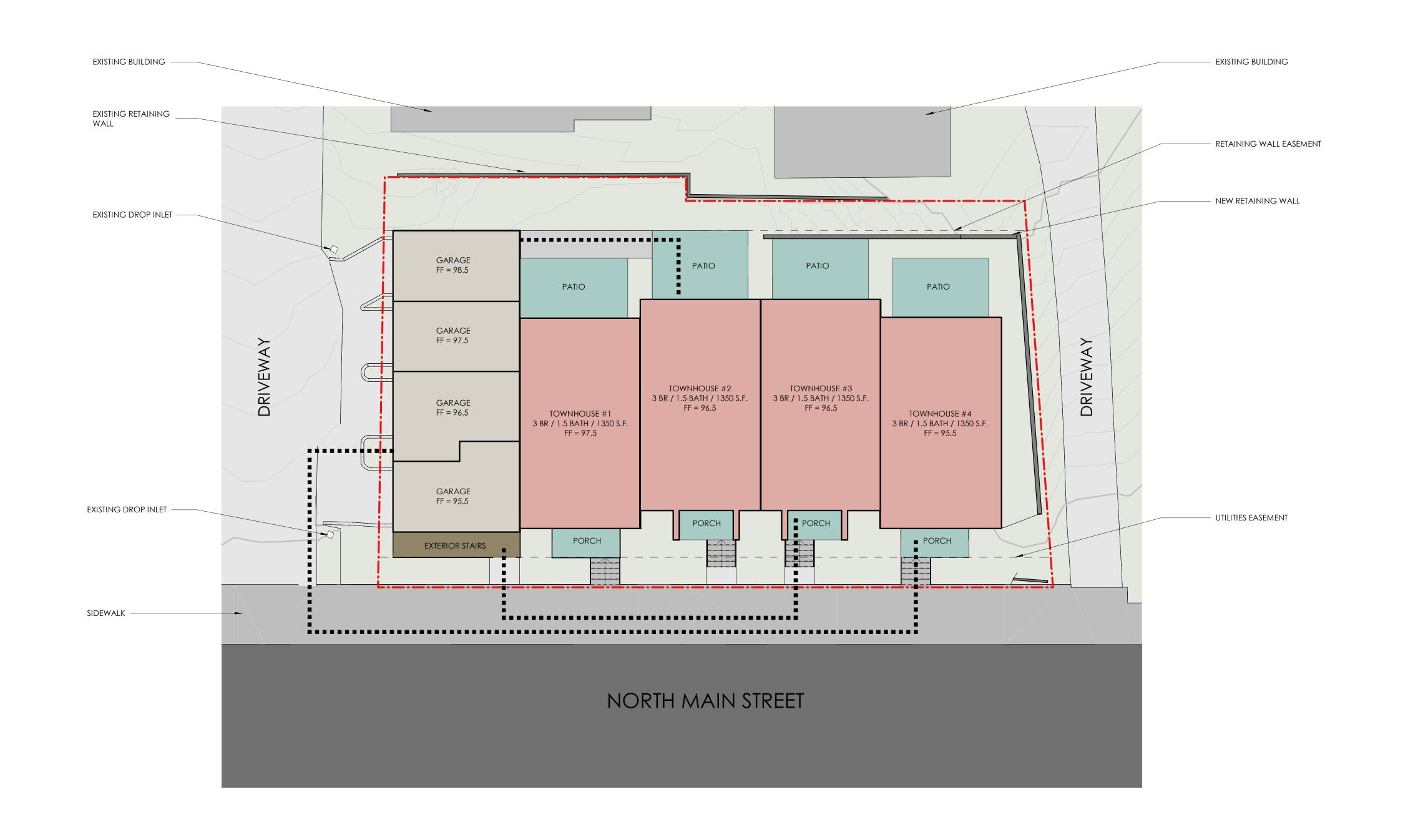
Checked By:
Drawn By:


Sheet Title:

SITE PLAN

SHEET NUMBER:

A1.1









PHOTOGRAPH DESCRIPTIONS

- 1. VIEW FROM NORTHWEST CORNER OF SITE LOOKING SOUTHEAST.
- 2. VIEW FROM NORTHWEST SIDE OF SITE LOOKING EAST.
- 3. VIEW FROM VIEW FROM WEST SIDE OF SITE LOOKING EAST.
- 4. VIEW FROM NORTH SIDE OF SITE LOOKING SOUTH.
- 5. VIEW FROM NORTHEAST CORNER OF SITE LOOKING SOUTHWEST.
- 6. VIEW FROM TOP OF DRIVEWAY ON NORTH END OF SITE.
- 7. VIEW FROM SOUTH SIDE OF SITE LOOKING NORTH.
- 8. VIEW FROM SOUTHWEST SIDE OF SITE LOOKING NORTHEAST.
- 9. VIEW FROM SOUTHWEST CORNER OF SITE LOOKING NORTHEAST.



NOT FOR CONSTRUCTION

PROJECT:

SONOMA COUNTY HABITAT FOR HUMANITY SEBASTOPOL TOWNHOUSES

333 NORTH MAIN STREET SEBASTOPOL, CA 95472



Description:

CONCEPTUAL 07/16/21 PLANNING

REVIEW DESIGN REVIEW 10/15/21

DESIGN REVIEW 01/10/22 RESUBMITTAL

NOT FOR CONSTRUCTION

Project Number: 210401 Approved By:

Checked By: Drawn By:

Sheet Title:

EXISTING SITE PHOTOGRAPHS

SHEET NUMBER:

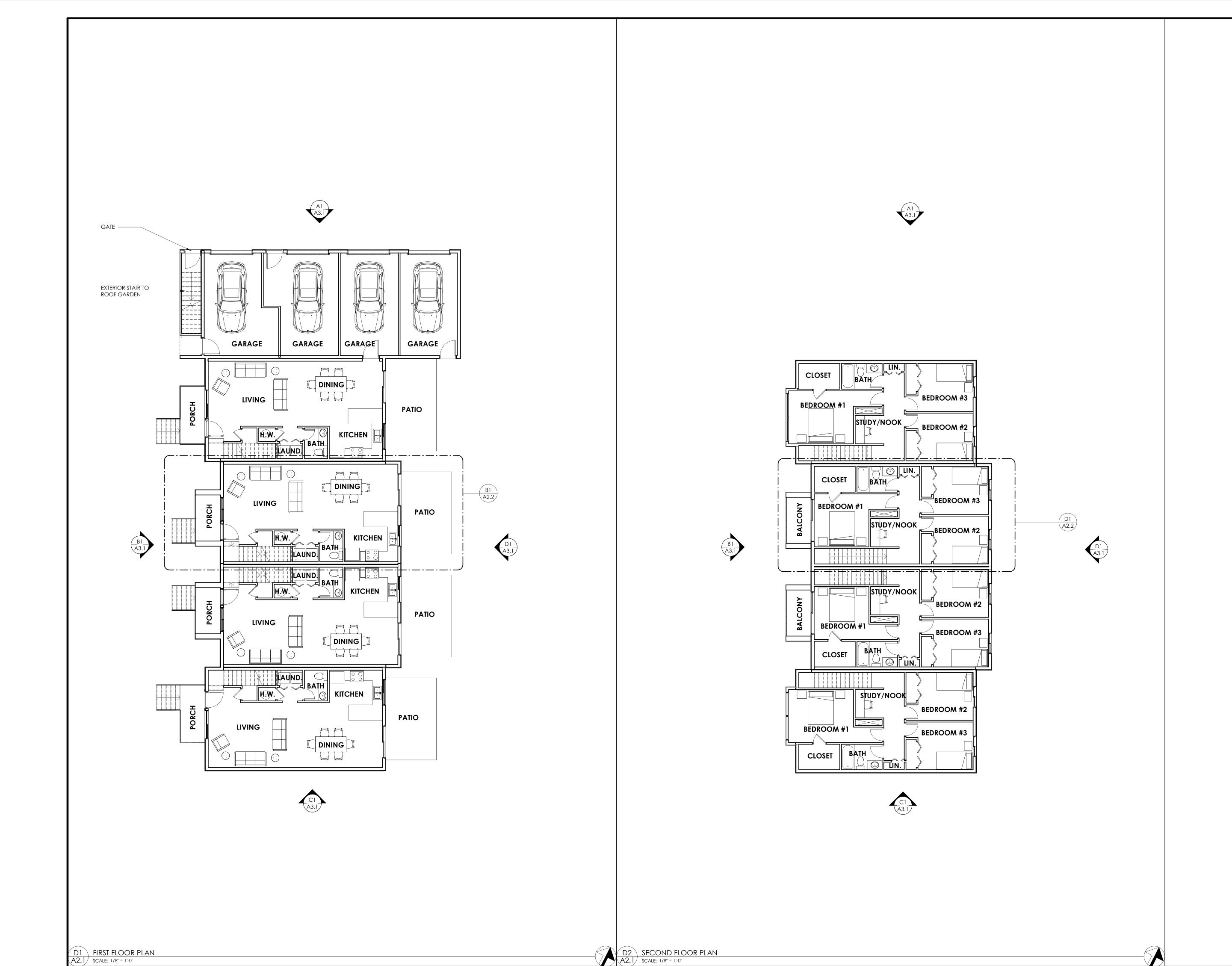












NOT FOR CONSTRUCTION



PROJECT:

SONOMA COUNTY
HABITAT FOR HUMANITY
SEBASTOPOL
TOWNHOUSES

333 NORTH MAIN STREET SEBASTOPOL, CA 95472



Description: Date:

CONCEPTUAL 07/16/21 PLANNING REVIEW

DESIGN REVIEW 10/15/21

DESIGN REVIEW 01/10/22 RESUBMITTAL

NOT FOR CONSTRUCTION

Project Number: 210401
Approved By: JK
Checked By: JB
Drawn By: SC

Sheet Title:

FIRST AND SECOND FLOOR PLANS

SHEET NUMBER:

A2.1

NOT FOR CONSTRUCTION



PROJECT:

SONOMA COUNTY HABITAT FOR HUMANITY SEBASTOPOL TOWNHOUSES

333 NORTH MAIN STREET SEBASTOPOL, CA 95472



Description: Date:

CONCEPTUAL 07/16/21 PLANNING REVIEW

DESIGN REVIEW 10/15/21

DESIGN REVIEW 01/10/22 RESUBMITTAL

> NOT FOR CONSTRUCTION

Project Number: 210401
Approved By: JK

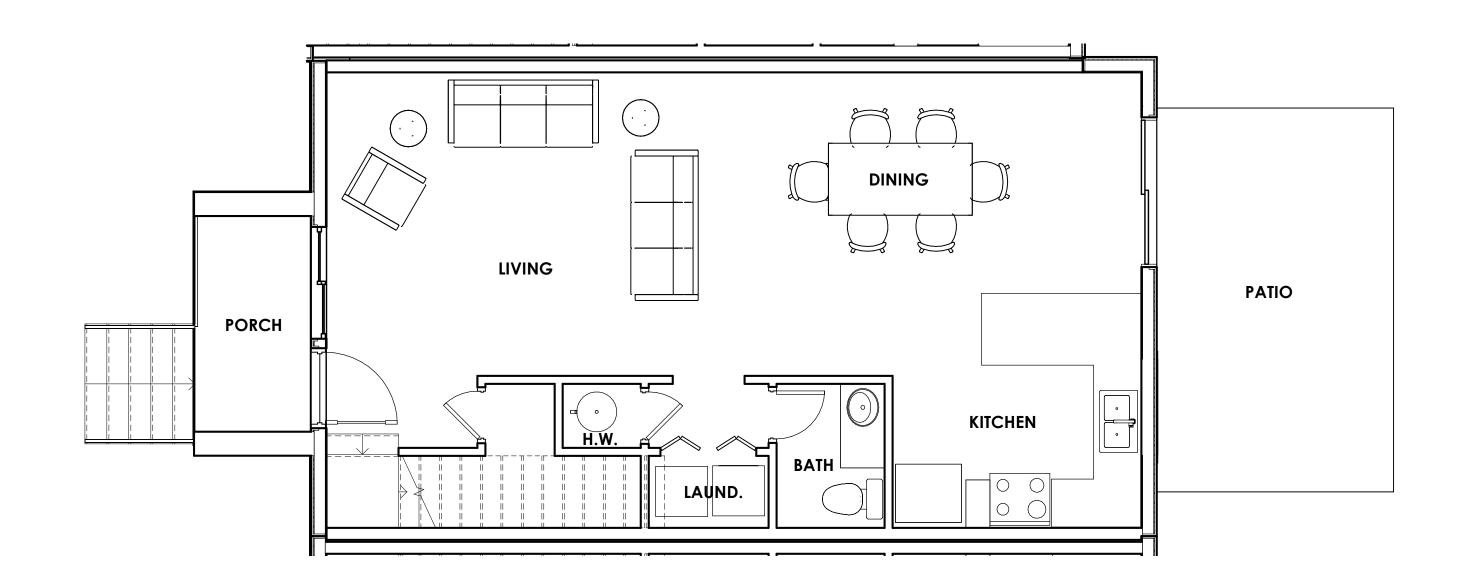
Checked By: Drawn By:

Sheet Title:

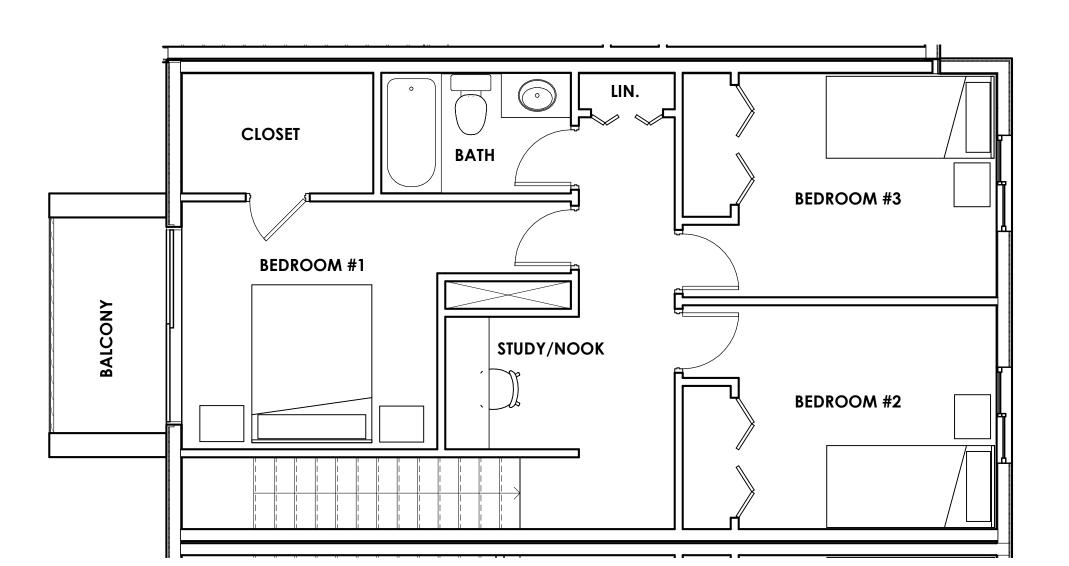
ENLARGED PLANS

SHEET NUMBER:

A2.2



B1 ENLARGED FIRST FLOOR PLAN
A2.2 SCALE: 1/4" = 1'-0"





ARCHITECTURE

200 E STREET, SANTA ROSA, CA 95404 707.544.3920 | www.jeffkatzarchitecture.co

PROJECT:

SONOMA COUNTY
HABITAT FOR HUMANITY
SEBASTOPOL
TOWNHOUSES

333 NORTH MAIN STREET SEBASTOPOL, CA 95472



NOTES

1. TOP - TOP OF PARAPET

2. TOR - TOP OF ROOFING

3. ALL ELEVATIONS ARE REFERENCED TO FINISH FLOOR OF LOWER FLOOR LEVEL OF LOWEST TOWNHOUSE.

4. ROOF DRAINS TO TERMINATE AT SPLASH BLOCKS & SURFACE DRAIN TO CATCH BASINS OR SIDEWALK DRAINS AS SHOWN ON CIVIL DRAWINGS.

5. ALL ROOFING IS SINGLE PLY MEMBRANE ROOFING.

Description: Date:

CONCEPTUAL 07/16/21 PLANNING REVIEW

DESIGN REVIEW 10/15/21

DESIGN REVIEW 01/10/22

RESUBMITTAL

DESIGN REVIEW TBD

RESUBMITTAL

NOT FOR CONSTRUCTION

Project Number: 210401
Approved By: JK

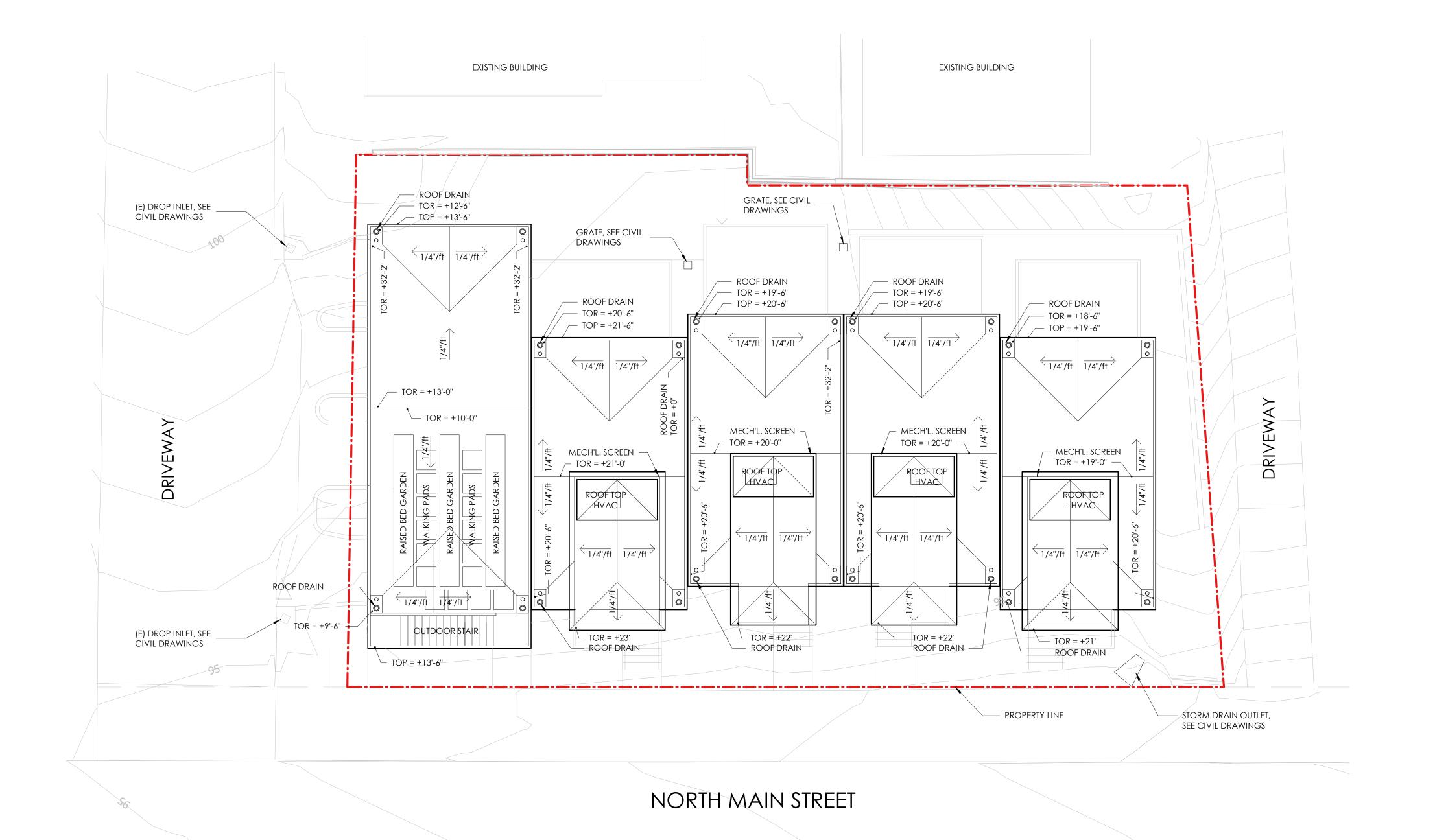
Checked By: JB
Drawn By: SC

Sheet Title:

ROOF PLAN

SHEET NUMBER:

A2.3





NOT FOR CONSTRUCTION

ARCHITECTURE

200 E STREET, SANTA ROSA, CA 95404
707.544.3920 | www.jeffkatzarchitecture.com

PROJECT:

SONOMA COUNTY

HABITAT FOR HUMANITY

SEBASTOPOL

TOWNHOUSES

333 NORTH MAIN STREET SEBASTOPOL, CA 95472

Sonoma County
Habitat
for Humanity

Description: Date:

CONCEPTUAL 07/16/21 PLANNING REVIEW

DESIGN REVIEW 10/15/21

DESIGN REVIEW 01/10/22 RESUBMITTAL

> NOT FOR CONSTRUCTION

Project Number: 210401
Approved By: JK
Checked By: JB
Drawn By: SC

Sheet Title:

EXTERIOR ELEVATIONS

SHEET NUMBER:

A3 1





PROJECT:

SONOMA COUNTY HABITAT FOR HUMANITY SEBASTOPOL TOWNHOUSES

333 NORTH MAIN STREET SEBASTOPOL, CA 95472



B1 VIEW FROM NORTH MAIN STREET LOOKING EAST A3.2 N.T.S.





Date: Description:

CONCEPTUAL 07/16/21 PLANNING REVIEW

DESIGN REVIEW 10/15/21

DESIGN REVIEW 01/10/22 RESUBMITTAL

NOT FOR CONSTRUCTION

Project Number: 210401 Checked By:

Sheet Title:

SCHEMATIC RENDERINGS

SHEET NUMBER:

NOT FOR CONSTRUCTION



PROJECT:

SONOMA COUNTY
HABITAT FOR HUMANITY
SEBASTOPOL
TOWNHOUSES

333 NORTH MAIN STREET SEBASTOPOL, CA 95472



Date:

Description: CONCEPTUAL 07/16/21

PLANNING REVIEW

DESIGN REVIEW 10/15/21

DESIGN REVIEW 01/10/22 RESUBMITTAL

DESIGN REVIEW TBD RESUBMITTAL

NOT FOR CONSTRUCTION

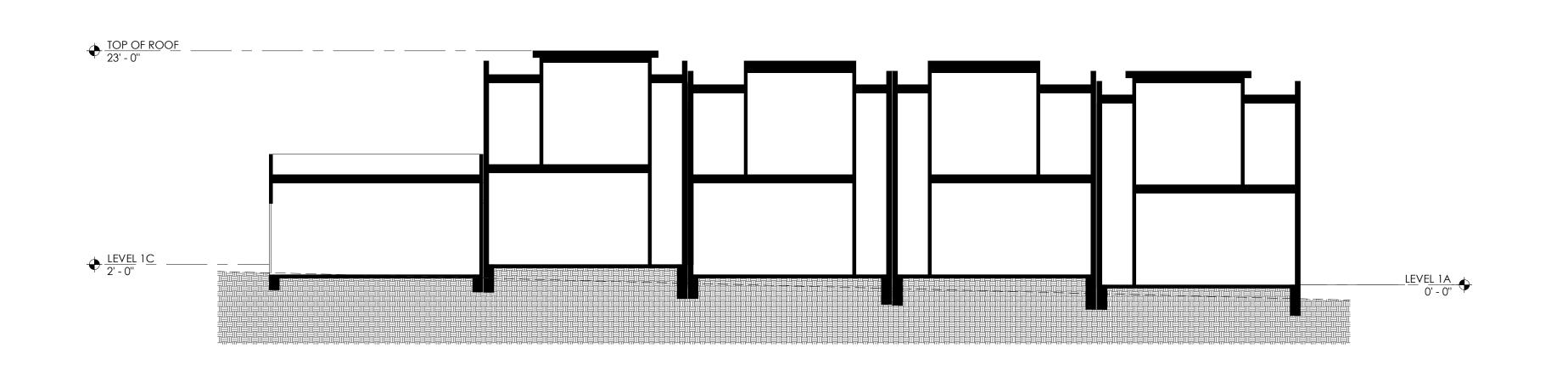
Project Number: 210401 Approved By: JK

Checked By: Drawn By:

Sheet Title:

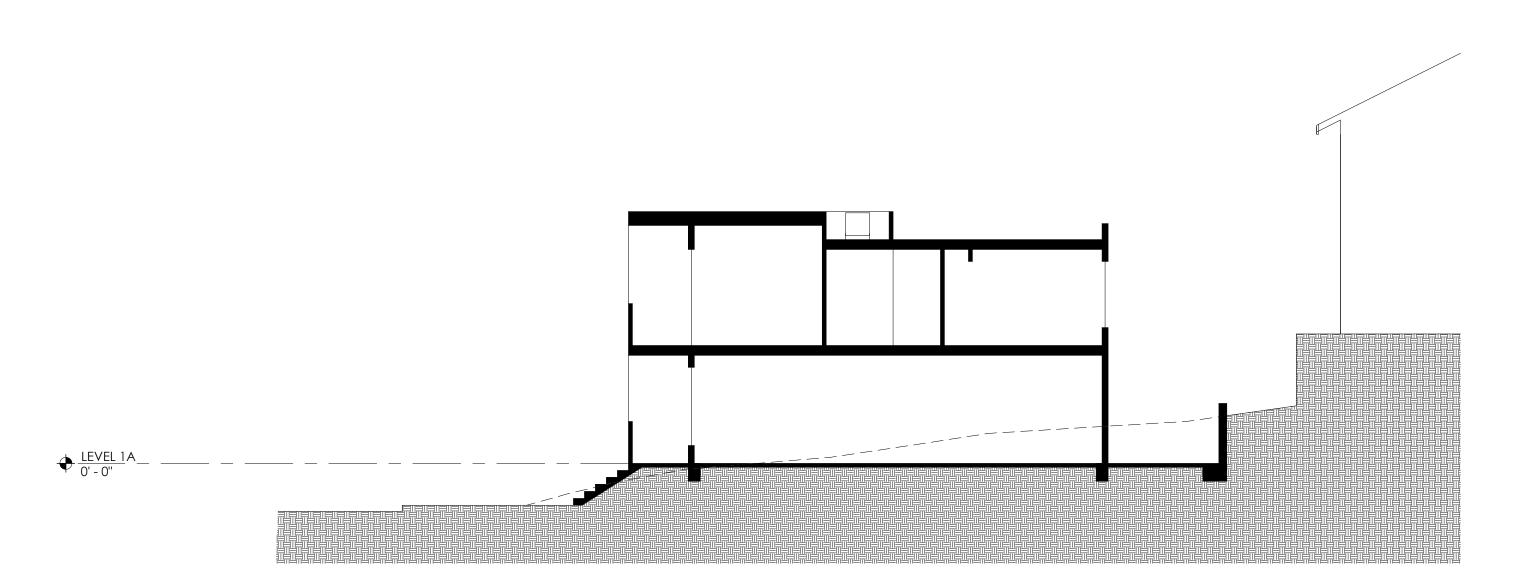
BUILDING SECTIONS

SHEET NUMBER:





D1 BUILDING SECTION
A4.1 SCALE: 1/8" = 1'-0"





City of Sebastopol

TREE REMOVAL PERMIT Application and Checklist

The submittal information shall be provided to the Planning Department. All submittal information shall be presented along with the related fees, and any additional information required by the Planning Department before the application can be accepted as complete.

		Planning File #:			
		Date Filed:			
		Total Fee Paid: \$			
		Received by:			
		Date Application Deemed			
		Complete:			
	PROJECT INFORMATION				
ADDRESS:	333 North Main Street	ASSESSOR'S PARCEL #: 004-670-022000			
Applicant's Information		Owner's Information			
Name:	Jeff Katz Architecture	Name: Habitat for Humanities of Sonoma County			
Address:	200 E Street	Address: 1201 Piner Rd. Suite 500			
City, State, Zip:	Santa Rosa , CA, 95404	City, State, Zip: Santa Rosa, CA, 95402			
Phone #:	(707) 544-3920	Phone #: (707) 578-7707			
Fax #:		Fax #:			
Email:	jeff@jeffkatzarchitecture.com	Email: info@habitatsoco.org			
Signature:		Signature:			
Date:	03/17/2022	I certify that this application is being made with my consent Date:			
		Try			

					W ·	
Location Key	Species of Tree	Diameter at 4 ½ feet	Heritage Tree?	Area where tree is to be removed from?	Reason for Removal	Proposed Replacement
A	Monterey Cypress	24"	[] Yes [X] No	SW corner	incompatible w/grading	see attached landscape plan
В .	Monterey Cypress	36"	[] Yes [x] No	S Property line	incompatible w/grading	see attached landscape plan
С	Ornamental	16"	[] Yes [X] No	SE corner	incompatible w/grading	see attached landscape plan
D	Ornamental	6"	[] Yes [X] No	E Property line	incompatible w/grading	see attached landscape plan
Е			[] Yes [] No			
F	EXAMPLES LISTED BELOW:		[] Yes [] No			
Sample	(Q. lobata) Valley Oak	22.5"	[xx] Yes [] No	Back Yard near existing house	Large areas of decay in main trunk	4-15 Gallon live oaks, 2 here and 2 in the front yard
Sample	(S. semiperv.)	Multi trunks	[] Yes	Front Yard	Root-sprouted;	2-15 gallon

Tree Removal Permit - January 2005

Coast Redwood	5" – 9" diameter	[xx] No	weak; poor specimen/form.	redwoods @ rear property
				line

The submittal information shall be provided to the Planning Department. All submittal information shall be presented along with the Planning Application form, related fees, and any additional information required by the Planning Department before the application can be accepted as complete.

Upon receipt of this information the Planning Department has 30 days in which to determine if the application is complete. Once the application has been deemed complete, the project can be scheduled before the Tree Board. The Tree Board meets on the 1st and 3rd Wednesday of each month at Sebastopol City Hall, 7120 Bodega Avenue, Sebastopol, at 4:00 p.m.

The applicant and/or his representative must be present for any meetings. Failure to do so may result in the application being continued.

Size Limit: Plans should not be larger than 30" x 42" trimmed. All plans shall be folded into a 9" x 11" size. Unfolded plans will not be accepted.

<u>Scale</u>: The scale used on submittal plans shall generally be at a 1/8" = 1'0" for the architectural plans, 1" = 20' for site engineering plans. Include a north arrow, the scale and a bar scale on all plans.

ciigii	engineering plans. Include a north arrow, the scale and a our scale on an plans.					
[X]	1.	Application Form:(1) Completed and signed by applicant and property owner.				
[]	2.	Fee: As defined on the fee schedule listed on the Master Planning Application. Checks should be made payable to the City of Sebastopol.				
X	3.	Location Map:(1) Indicate the subject parcel(s) and adjacent streets on an 8 1/2" x 11" map.				
[]	4.	Written Statement providing a description of tree(s) proposed to be removed.				
×	5.	Site Plans:				
×	6.	Site Photographs:				

INDEMNIFICATION AGREEMENT

"As part of this application, applicant agrees to defend, indemnify, release and hold harmless the City, its agents, officers, attorneys, employees, boards and commissions from any claim, action or proceeding brought against any of the foregoing individuals or entities, the purpose of which is to attack, set aside, void or annul the approval of this application or the adoption of the environmental document which accompanies it or otherwise arises out of or in connection with the City's action on this application. This indemnification shall include, but not be limited to, damages, costs, expenses, attorney fees or expert witness fees that may be asserted by any person or entity, including the applicant, arising out of or in connection with the City's action on this application, whether or not there is concurrent passive or active negligence on the part of the City.

If, for any reason any portion of this indemnification agreement is held to be void or unenforceable by a court of competent jurisdiction, the remainder of the agreement shall remain in full force and effect."

Applicant's Signatur Date Signed 3-17-2022 Planning File No._____

NOTE: The purpose of the indemnification agreement is to allow the City to be held harmless in terms of potential legal costs and liabilities in conjunction with permit processing and approval.

NOTICE OF MAILING:

Effective immediately, email addresses or facsimiles will be used for sending out of staff reports and agendas to applicants, their representatives, property owners, and others to be notified if an email address or facsimile number is available.

Please sign and acknowledge you have been notified of the Notice of Mailing for applications and have provided an email address or fax number.

Printed Name

Public Notification of Tree Removal

Trees proposed for removal shall be marked by THE APPLICANT with a form prescribed by the City (attached). Notice of a Tree Removal Permit application shall be posted on the subject parcel on affected tree(s), and in at least two public places within 300 feet of the affected trees, at least ten (10) calendar days prior to the date of the Sebastopol Tree Board meeting at which the application will be considered.

THIS IS TO CERTIFY THAT I, THE APPLICANT, AM RESPONSIBLE FOR POSTING THE TREE(S) PROPOSED FOR REMOVAL WITH THE ATTACHED FORM WITHIN 5 DAYS OF FILING THIS TREE REMOVAL APPLICATION. FAILURE TO POST THE PROPOSED TREE(S), AS REQUIRED, MAY RESULT IN THE APPLICATION BEING CONTINUED OR DENIED.

If you need help in posting the proposed tree(s), please contact the Planning Department at 707-823-6167

Please sign and acknowledge you have been notified of the Posting of Tree(s)

Requirement

Printed Name



City of Sebastopol

NOTICE OF REQUEST FOR APPROVAL TO REMOVE TREES

Species:					
Address:					
Diameter at B	Breast Height (per tree): "d.b.h.				
Date Posted:	(5 days from filing of application)				
Designation:	Protected Native or Heritage Size				
*****	*******				
to remove a tree(has been submitted to the Sebastopol Tree Board (s). Anyone who holds an interest in this tree may stopol Planning Department at 707-823-6167.				
Bodega Avenue, Seba	at Sebastopol City Hall, City Hall Conference Room, 7120 stopol at 4:00 p.m.				
*****	********				
IT IS A MISDEM	EANOR TO DEFACE OR REMOVE THIS NOTICE.				



TREE REMOVAL PERMIT WRITTEN DESCRIPTION

The property at 333 North Main Street is an existing vacant lot.

The proposed project would consist of (4) three-bedroom, two story townhouses with (4) one car garages.

There are (4) trees that are proposed to be removed.

The two larger trees are Monterey Cypress which are not on the list of trees native to Sebastopol. The two smaller trees are ornamentals and not of significance by either size or species.

The City has a preliminary arborist report for the two larger trees near the south property line. One of the two larger trees is on the neighbor's property to the south. The neighbor is in favor of this project and agrees that the tree can be removed.

The proposed landscape plan shows replacing trees with approximately (14) new trees.

The trees are proposed to be removed because the natural grade at the south property edge and the south east corner make the property unfeasible to develop unless grading and retaining walls are utilized there, and this grading and retaining would be incompatible with saving the trees.

RESOLUTION NUMBER: 6470-2022

A RESOLUTION OF THE CITY COUNCIL OF THE CITY OF SEBASTOPOL
ADOPTING AN EXEMPTION FROM THE CALIFORNIA ENVIRONMENTAL QUALITY ACT (CEQA), APPROVE
THE CONDITIONAL USE PERMIT FOR RESIDENTIAL ONLY IN A COMMERCIAL ZONE; AND, A TENTATIVE
MAP FOR

THE PROPERTY AT 333 NORTH MAIN STREET (APN 004-670-022)

WHEREAS, an application for 1) a Conditional Use Permit to allow a residential only development in a Commercial District, 2) Tentative Map for a 4-Unit Townhome project know as Habitat for Humanity Townhomes, and 3) Environmental Review, was filed by Jeff Katz on January 24, 2022 which consists of subdividing a vacant 0.17 acre parcel (APN 004-670-022) into 4 lots to be developed into 4 townhomestyle three bedroom units, landscaped areas, private rear yards, front porches, and 4 one car garages (the "Project"); and,

WHEREAS, the Project, as conditioned, is consistent with the Central Core Land Use designation of the General Plan and General Plan goals and policies, in that the Project is consistent with the General Plan as follows:

- 1. Goal LU1 Maintain Sebastopol as a unique, charming, and environmentally sensitive small town that provides residents, businesses, and visitors with opportunities to enjoy a high quality of life, by developing housing opportunities for four families in a townhouse format that fits within the town's character.
- 2. Policy LU 1-2: Avoid urban sprawl by concentrating development within the City limits; favor infill development over annexation, by developing a vacant site within city limits.
- 3. Policy LU 5-5: Strongly encourage residential development in a balanced and efficient pattern that reduces sprawl, preserves open space, and creates convenient connections to other land uses, by developing an existing vacant lot within the central core of the City.
- 4. Policy LU 6-2: Promote compact urban form that provides residential opportunities in close proximity to jobs, services, and transit, in that the projects proposed are townhouse development in the Downtown Core and nearby to employment opportunities, schools, retail, and along the City's main transit corridor.
- 5. Policy C-3: The City will encourage long-term and permanent affordability of extremely low, very low, low, and moderate income and special needs housing, by providing moderate home ownership opportunities. The project also provides affordable housing to a variety of families through the Habitat for Humanity program.
- 6. Policy C-4: The City will encourage development of new housing to meet a range of income levels, including market-rate housing, and a variety of housing sizes and types, by developing four townhome units available to moderate or low income households.
- 7. Goal D-1: Promote Housing Affordability for both Renters and Homeowners
- 8. Policy D-5: The City will promote the ability for lower and moderate-income households to become homeowners, by the project also provides affordable housing to a variety of families through the Habitat for Humanity program. And,

WHEREAS, the Project, with the approval of a Conditional Use Permit, would be consistent with the applicable provisions of SMC Chapter 17, Section SMC 17.25.020, Allowed uses, which allows a residential-only use within a Commercial Zoning District with the approval of a Use Permit, and if the Findings can be made that it will not create adverse effects on commercial uses or street-front vitality and that the project will be compatible with nearby uses and development; and,

WHEREAS, granting a Conditional Use Permit for the Project, in that:

- 1. The establishment, maintenance, and operation of the use applied for will not, under the circumstances of the particular case (location, size, design, and operating characteristics), be detrimental to the health, safety, peace, morals, comfort, or general welfare of persons residing or working in the area of such use or be detrimental or injurious to property and improvements in the neighborhood or to the general welfare of the City as it complies as follows:
 - a. This project, as proposed, will not be detrimental to the health and safety of the community as it will increase the housing stock available to workers in the area, and will develop a vacant lot and provide housing to a variety of income levels.
 - b. The Project meets this finding in that the site is at the end of the Downtown Core district and currently is a vacant lot. The lots around this project are residential multifamily and the Masonic Lodge to the north and as proposed would be compatible with nearby uses. The Project would therefore not be detrimental to the viability of nearby businesses.
 - c. The site would be difficult to develop as a commercial use due to the lot configuration and size, and potential for required parking.

WHEREAS, the Project is consistent with the SMC 17.25.030, Development Standards, in that the Project meets the height, setbacks, minimum Floor Area Ratio (FAR, 1.0 for Downtown Zone), open space, and other provisions of the Downtown Zone and the R7 zoning district (as required for residential-only development) as follows:

- 1. The project as proposed meets the height requirements in that 40ft is allowed and 23ft is proposed.
- 2. The project meets the setback requirements as followed

Required Front: 0' Proposed: 5'
 Required Side: 0' Proposed: 5'
 Required Rear: 5' Proposed: 16.5'

- 3. The project as proposed meets the FAR of downtown 1.0 when using the Net FAR of the site, with a FAR of 1.09.
- 4. Four on-site and four off-site parking spaces will be provided. And,

WHEREAS, granting a Tentative Map for the Project is appropriate as it complies with SMC 16.28.070(A) in that:

- 1. The proposed subdivision, as conditioned, together with the provisions for its design and improvement, is consistent with the General Plan as detailed above, and will be consistent with applicable provisions of SMC Chapter 16 and the State Subdivision Map Act (SMA); and
- 2. The design of the proposed subdivision provides, to the extent feasible, for future passive or natural heating or cooling opportunities in the subdivision, as described in the State Subdivision Map Act and any guidelines promulgated by the City Council.
- 3. As conditioned, the Project will comply with the California Green Building Standard Code (CalGreen) requirements for energy efficient buildings and appliances, including Tier 1 standards required by the City of Sebastopol (which are higher than the base State requirements for green design). CalGreen Standards require that buildings reduce water consumption, employ building commissioning to increase building system efficiencies, divert construction waste from landfills, and install low pollutant emitting finish materials.

WHEREAS, the Project is exempt from the California Environmental Quality Act (CEQA) Guidelines, Section 15303(b) which exempts "A duplex or similar multi-family residential structure, totaling no more than

four dwelling units. In urbanized areas, this exemption applies to apartments, duplexes, and similar structures designed for no more than six dwelling units." In that;

1. The Project consists of four townhome units on a vacant lot surrounded by developed properties in an urban setting. The Project would be consistent with this exemption as it proposes four attached multi-family residential units and will not create any new environmental impacts as it will be in an already developed area.

WHEREAS, the Planning Commission held a duly noticed preliminary public hearing on September 28, 2021, and provided comments to the applicant about parking concerns, accessory dwelling unit options, and grading requirements; and

WHEREAS, the Design Review Board held a duly noticed preliminary public hearing on November 3, 2021, and provided comments to the applicant on the design of the building, landscaping options, and tree protection options; and

WHEREAS, the Planning Commission held a duly noticed preliminary public hearing on June 14, 2022, heard a staff report, received public testimony, and considered applications for a Conditional Use Permit, Tentative Map, and Environmental Review, and voted unanimously to adopt Resolution 2022-003 recommending the City Council approve the Project; and

WHEREAS, the City Council of the City of Sebastopol held a duly noticed preliminary public hearing on August 2, 2022, heard a staff report, received public testimony, and considered the applications for a Conditional Use Permit, Tentative Map, and Environmental Review.

NOW, THEREFORE, BE IT RESOLVED THAT, the City Council of the City of Sebastopol, California, does hereby find the Project is exempt from the California Environmental Quality Act (CEQA), under CEQA Guidelines, Section 15303(b) which exempts "A duplex or similar multi-family residential structure, totaling no more than four dwelling units."

NOW, THEREFORE, BE IT FUTHER RESOLVED THAT, the City Council of the City of Sebastopol, California, does hereby approve, based on the findings above and subject to the Specific Conditions of Approval in Exhibit B and Standard Conditions of Approval in Exhibit C:

- 1. A Conditional Use Permit to permit residential only in the Downtown Commercial (CD) district;
- 2. The Tentative Map, included in Exhibit A, to subdivide a vacant 0.17-acre parcel into 4 lots and a common area, to be developed with 4 townhome-style studio units, landscaped areas, and parking.

The above and foregoing Resolution was duly passed, approved and adopted at a meeting by the City Council on the 2nd day of August 2022.

I, the undersigned, hereby certify that the foregoing Resolution was duly adopted by City of Sebastopol City Council following a roll call vote:

VOTE:

Ayes: Councilmembers Glass, Gurney, Rich, Vice Mayor Hinton and Mayor Slayter

Noes: None Absent: None Abstain: None



ATTEST: Mary C Gourley

Mary Gourley, Assistant City Manager/City Clerk, MMC

APPROVED AS TO FORM:

Larry McLaughlin, City Attorney

PROJECT INFORMATION

PROJECT ADDRESS: 333 N MAIN STREET SEBASTOPOL, CA

PROJECT APN: 004-670-022

OWNER/DEVELOPER: HABITAT FOR HUMANITY SONOMA COUNTY

C/O JEFF KATZ 200 E STREET, SANTA ROSA, CA, 95404

CIVIL ENGINEER: BC ENGINEERING GROUP, INC.

418 B STREET, THIRD FLOOR SANTA ROSA, CA 95401 (707) 542-4321

RAY CARLSON AND ASSOCIATES, INC SURVEYOR:

411 RUSSELL AVENUE SANTA ROSA, CA 95403 (707) 528-7649

SEBASTOPOL FIRE DEPARTMENT

AREA: 0.17 ACRES CD (DOWNTOWN CORE) ZONING:

SEWAGE DISPOSAL: CITY OF SEBASTOPOL CITY OF SEBASTOPOL WATER SUPPLY:

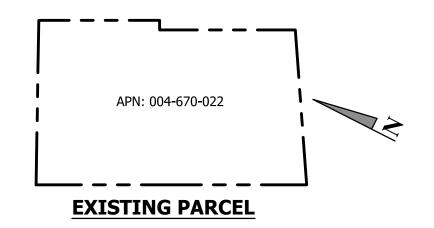
LAND USE: VACANT COMMERCIAL LND W/UTIL (CENTRAL CORE)

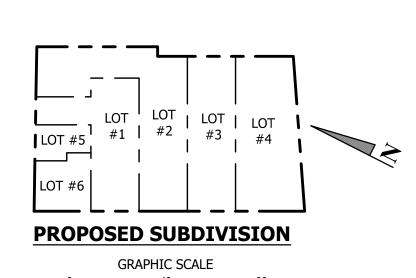
FIRE PROTECTION RESPONSE AREA: CITY OF SEBASTOPOL

FIRE DISTRICT:

VICINITY MAP 333 NORTH MAIN STREET, SEBASTOPOL, CA

VICINITY MAP





1 inch = 40 ft

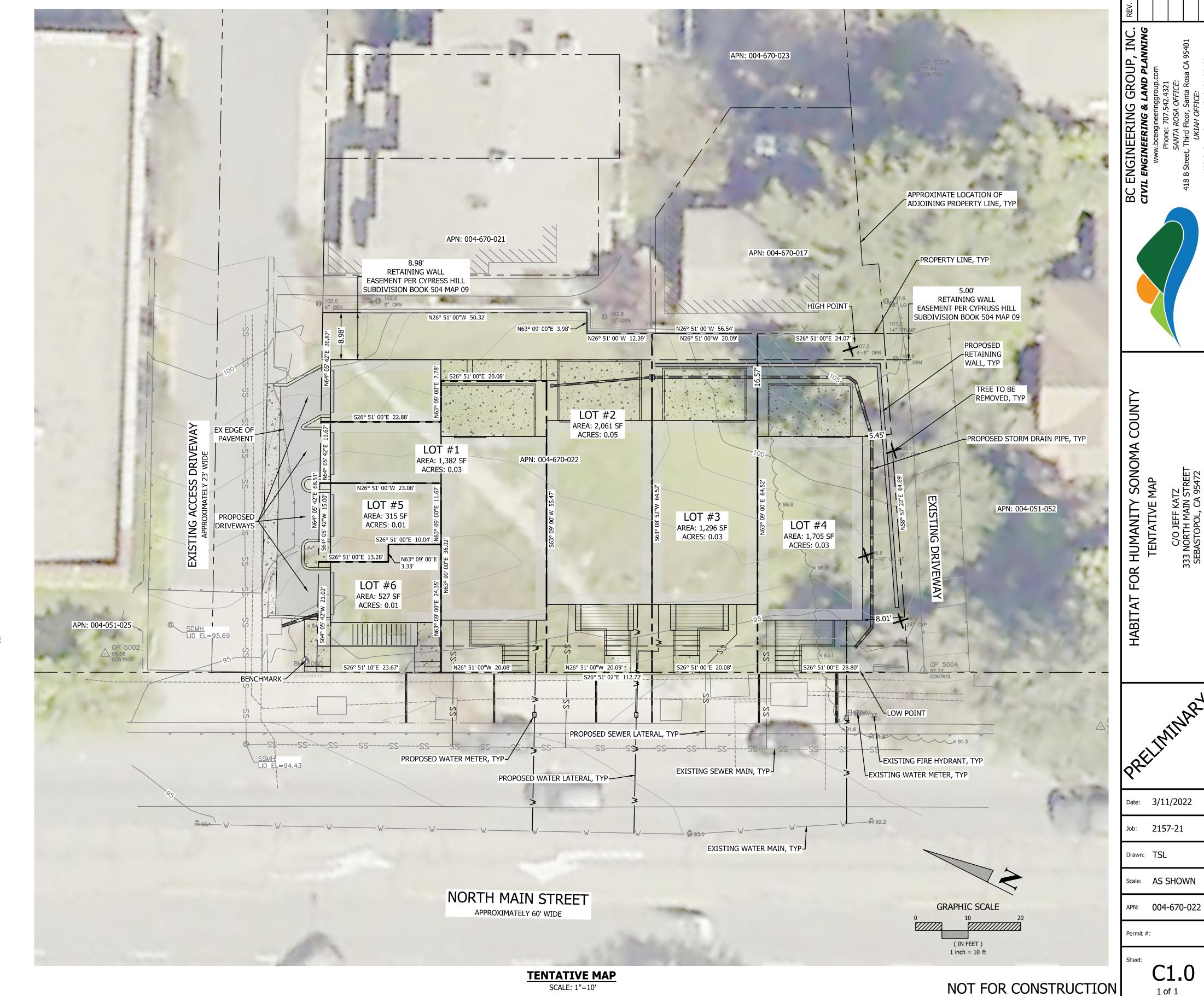
TENTATIVE MAP DRAWING FOR

HABITAT FOR HUMANITY SONOMA COUNTY

333 NORTH MAIN STREET SEBASTOPOL, CA 95472 APN: 004-670-022

EXHIBIT A TENTATIVE MAP





SCALE: 1"=10'


AREA DRAIN ASSESSOR'S PARCEL NUMBER CATCH BASIN CENTERLINE CUBIC YARD DROP INLET **EXISTING GROUND** EX or (E) **EXISTING** FLOOR DRAIN FINISH GRADE **FLOWLINE** FINISHED SURFACE FOOT / FEET GRADE BREAK HIGH POINT INVERT GRADE INVERT LENGTH LINEAL FOOT/FEET MAXIMUM MATCH EXISTING MINIMUM NOT TO SCALE PROPERTY LINE SQUARE FEET TOP OF BANK TYPICAL

LINETYPE LEGEND

YARD, YARDS

	EXISTING STORMWATER PIPE
	PROPERTY LINE
>	PROPOSED FLOWLINE
	PROPOSED RETAINING WALL
	PROPOSED STORMWATER PIPE

HATCH LEGEND



CONCRETE **ASPHALT**

DECK

EXHIBIT B RECOMMENDED CONDITIONS OF APPROVAL

Habitat For Humanity 333 North Main Street APN 004-670-022. File 2022-006

Planning Department:

- Plans and elevations shall be in substantial conformance with plans prepared by Jeff Katz, Architect, stamped received on March 10, 2022, and on file at the City of Sebastopol Planning Department, except as modified
- 2. All construction shall conform to the approved plans, unless the design is modified by the Design Review Board. The applicant shall obtain a Building Permit prior to the commencement of construction activities.
- 3. This approval does not include any signs. Any new signs that will identify the use of this property are subject to the prior approval of the Design Review Board or City staff, as appropriate.
- 4. The Use Permit and Tentative Map shall be in effect unless it is abandoned or closed for 12 months or longer.

Building Department:

- 5. The Planning Conditions of Approval shall be printed on plan sheets in the plan set.
- 6. The project shall comply with the City's Row Housing Policy.
- 7. A geotechnical report is required for this project.
- 8. The project is required to comply with CalGreen and the Tier 1 level excluding Division A4.2 Energy Efficiency, as adopted and amended by the City. The worksheets can be located on the City's website on the Building Department page. The worksheet are to be printed on the plan sheets in the plan set.
- 9. The project is required to comply with the City's Mandatory Photovoltaic System Requirements.
- 10. A Boundary and Topographic Survey prepared by a licensed land surveyor or civil engineer shall be provided with the building permit application.
- 11. Before approval of the foundation inspection: A licensed Land Surveyor or Civil Engineer with proper certification shall conduct a survey of all property lines and install property line markers that can be readily verified by Building Inspection staff to verify setbacks and submit a written (stamped) confirmation to the Building Department that the staking of the property lines has been completed.
- 12. Before approval of the foundation inspection: The project Geotechnical Engineer shall inspect all foundation, excavations and submit a written (stamped) verification that all is in conformance with the approved Construction Documents.

- 13. Before approval of the foundation inspection: The project structural Engineer, Architect, or Special Inspector shall inspect all foundation reinforcing and related hardware and submit a written (stamped) verification that all is in conformance with the approved Construction Documents.
- 14. Before approval of the framing inspection: The project structural Engineer, Architect, or Special Inspector shall inspect all lateral force resisting elements of the structure and submit a written (stamped) verification that all is in conformance with the approved Construction Documents.

Fire Department:

- 15. Automatic Fire Sprinklers Suppression System.
 - a. Audible Fire Bell.
 - b. Sprinkler Backflow Preventer.

Public Works Department:

16. Shall have a Passive Purge fire sprinkler system or a Reduced Pressure backflow device on each water service connection.

Engineering Department:

Tentative Map – Conditions of Approval

In addition to the Engineering and Public Works Department Standard Conditions of Approval the following conditions of approval shall also apply:

Final Map

- 17. Applicable engineering map review fees will be due and payable at the time of initial submittal of the final map. Except as otherwise stated in these conditions of approval, other Public Works' fees and deposits, including but not limited to engineering plan review, construction inspection and impact fees, will be due and payable at the time of subsequent plan reviews and/or permit issuance.
- 18. A Final Map prepared by a licensed land surveyor or civil engineer in accordance with the Subdivision Map Act, the approved Tentative Map, and these conditions of approval, shall be submitted to the City Engineer for review.
- 19. All property corners for each lot shall be monumented with no less than 3' long by 1/2" diameter galvanized steel pipe imbedded no less than 24" into ground, except as otherwise expressly permitted in writing by the City Engineer.
- 20. Complete the required subdivision improvements prior to recordation of the map or enter into an Improvement Agreement and post security with the City of Sebastopol prior to the filing of the Final Map, agreeing to complete the required subdivision improvements within 24 months after the filing of the map. The Improvement Agreement shall be recorded with the map.

- 21. Transmit by certified mail a copy of the conditionally approved Tentative Map together with a copy of Section 66436 of the State Subdivision Map Act to each public entity or public utility that is an easement holder of record. Written compliance shall be submitted to the City of Sebastopol.
- 22. Execute a covenant running with the land on behalf of applicant and its successors, heirs, and assigns agreeing to annex this subdivision into the existing City of Sebastopol Lighting Assessment District.
- 23. Prepare and submit CC&Rs for the project providing for the maintenance of the private facilities, including, but not limited to, the retaining wall, drainage improvements, common garage structure, roof top community garden and driveway. CC&Rs shall also prescribe and assign one specific and sole single-car garage space to, and for the exclusive use and benefit of, each respective lot with full and complete obligation and responsibility for the upkeep and maintenance thereof, that will endure and run with the land and be binding on all future respective owner(s) of each lot.
- 24. Private drainage easements over portions of Lots 2, 3 & 4, in favor of respective upstream lot(s) that drain through respective downstream lot(s) shall be established on the Final Map.
- 25. The Declaration of Restrictions ("Declaration") recorded October 12, 1990, under document 1990-0101407, Official Records of Sonoma County provides for the installation and maintenance of landscaping, paving, utilities, lighting, drainage and all other improvements on the existing common driveway lot (referred to as Parcel 2 of Parcel Map 126) and two adjacent 16' wide easements over lands of Masonic Association and said Parcel 2, and the cost thereof to maintain these improvements shall be shared equally by the owners of Parcels 1 and 3 of said Parcel Map 126, or any portion or portions thereof, which includes the applicant's subject property. Therefore the provisions of said Declaration shall be incorporated into the CC&R's for the project required under COA 23 herein for the maintenance of the common driveway.
- 26. The Final Map shall be prepared for the four residential townhouse lot subdivision plus one common lot for the common garage structure with roof top community garden. Lots #1, #2, #3 and #4 shall generally be configured as shown on the approved Tentative Map, except that Lots #1 and #2 shall not include any portion of the common garage structure and roof top community garden within each respective lot's boundaries.

Improvement Plans

- 27. Improvement Plans prepared by a Registered Civil Engineer shall be submitted for the review and approval of the City Engineer showing all proposed grading, paving, utilities and drainage improvements. Improvements plans shall include but not be limited to street and utility information, all concrete curbs, gutters, sidewalk, walkways, storm drain system, striping and signing, paving, water lines and sewer lines, erosion and sediment control, Storm Water Pollution Prevention Plan, and any necessary transitions for the portion of the public street fronting the project, if applicable. All improvements shall be designed in accordance with the City of Sebastopol Standard Details and Specifications.
- 28. Improvement Plans for proposed work in State right of way shall also be submitted to Caltrans for Encroachment Permit review. Prior to the City approving Improvement Plans

- a Caltrans Encroachment Permit for the proposed work within the State right of way shall first be obtained and a copy shall be provided to the City.
- 29. A City of Sebastopol encroachment permit for work on City utilities including water supply and sanitary sewer connections.
- 30. Applicant shall submit to the City Engineer for review and approval, a grading plan conforming to Sebastopol Standard Details and Specifications prepared by a Registered Civil Engineer, obtain a Grading Permit, and shall post sufficient surety guaranteeing completion.

EXHIBIT C RECOMMENDED STANDARD CONDITIONS OF APPROVAL

Habitat For Humanity 333 North Main Street APN 004-670-022, File 2022-006

- 1. All plans shall include a brief description of the project on the cover sheet.
- 2. All submitted building permit plan check sets shall include a plan sheet incorporating these conditions of approval.
- 3. Except as otherwise noted in these conditions of approval, the plans submitted to the Building Department for plan check shall be in substantial conformance to those approved by the review body. If any changes are made to submitted plans which were approved by the review body the applicant shall work with the Planning Department to determine if the changes are significant enough to once again be seen by the review body, or if staff can approve the changes. Any changes that have not been approved by Planning staff are not approved. Construction or demolition work that does not conform to the Planning approval is not valid and shall be subject to stop work orders and may require removal.
- 4. Site landscaping shall be generally consistent with the Landscape Plan included as part of "Exhibit A" on file with the Sebastopol Planning Department. The final landscape plan shall be stamped by a licensed landscape architect and filed with the Planning Department prior to occupancy. Plans for any irrigation of the site shall be incorporated into the landscape plan. All planting shown on the approved plan shall be installed prior to occupancy of the proposed project. Upon the request of an Applicant to receive a Temporary Certificate of Occupancy and at discretion of the Planning Director, landscape installation may be suitably guaranteed by posting a cash bond equal to 100% of the cost and installation of any landscape improvements.
- 5. Acceptance of the construction drawings and specifications does not release the applicant and owner from correction of mistakes, errors, or omissions contained therein. If, during the course of construction, the field conditions or other previously unknown conditions require a modification or a departure from the accepted plans, the applicant shall provide the modifications or departure and specify the correction of mistakes errors, or omissions in compliance with the CBC and City Standards.
- 6. The City of Sebastopol and its agents, officers and employees shall be defended, indemnified, and held harmless from any claim, action or proceedings against the City, or its agents, officers and employees to attach, set aside, void, or annul the approval of this application or the environmental determination which accompanies it, or which otherwise arises out of or in connection with the City's action on this application, including but not limited to, damages, costs, expenses, attorney's fees, or expert witness fees.
- 7. A Construction Management Plan (CMP) shall be submitted to the City as part of the Building Permit and/or Grading Permit and shall be incorporated into the plans, unless waived by staff. The City's CMP template, provided by the Planning Department, may be used for small, infill projects. Revisions to the CMP to increase or add on time to the construction timeline shall be coordinated with the Building Official and any additional requests will be at the applicant's responsibility.

This CMP shall be a binding document. Failure to adhere to the CMP may result in a

"Stop Work Notice" being placed on the project. An electronic copy of the APPROVED CMP shall be submitted to the City, and may be posted to the city's website. The CMP shall be updated as project conditions warrant. Updates to the CMP shall be provided to the City for review and approval. The CMP shall include but not be limited to:

- a) Work schedule (start of construction date, road or lane closure intent/dates, important milestones and proposed final dates)
- b) Construction Hours
- c) Travel routes and turn-around locations with staff approval
 - Impact to state highways
- d) Road and/or lane closures (Applicant to provide information on how many anticipated road closures, and the reasons for each road closure).
- e) Worker auto parking space locations/construction parking
- f) Phasing (if applicable)
- g) If construction improvements are located in areas of slopes 15% or greater, the Contractor shall provide safe temporary hard surface stair access to the improvements, unless waived by the Building Official. This access shall be shown on the CMP.
- h) Projects that require a grading permit shall comply with the City's grading ordinance.

The CMP may be more stringent if the project is located close to schools or in impacted neighborhoods. A CMP may be required to be modified if a neighborhood becomes "impacted" during the course of the construction. Impacted neighborhoods are defined as areas in geographic proximity (i.e. using the same streets for access) with a significant number of simultaneous construction projects.

The hours of construction activity shall be limited 7:00 a.m. to 8:00 p.m., Monday through Friday, 8:00 a.m. to 5:00 p.m. on Saturdays with staff approval, depending on scope of work being done, or unless modified by a project's Specific Conditions of Approval.

A **24-inch** by **36-inch** weatherproof copy with items A-F posted on site. The remaining Construction Management Plan shall be made available on site. The Construction Management Plan shall be posted on the site as part of the job site signage and should include:

- a) Address of the project site.
- b) Permitted hours of construction and of deliveries/off-haul.
- c) Name, e-mail address and direct phone number of the General Contractor.
- d) Name, e-mail address and direct phone number of the person responsible for managing the project.
- e) Name and direct phone number of the party to call in case of an emergency.
- f) City of Sebastopol Building Department (707-823-8597).
- 8. All construction materials, debris and equipment shall be stored on site. If that is not physically possible, an encroachment permit shall be obtained from the Public Works Department prior to placing any construction materials, debris, debris boxes or unlicensed equipment in the right-of-way. The fee for using the right-of-way for storage of construction materials or equipment is \$10.00 per day. A minimum of 11' passable auto traffic clearance (paved travel way) shall be maintained at all times along the roadway. The placing of portable restroom facilities in the City right-of-way will not be permitted.

- 9. All portions of the job site shall be maintained in an organized and professional condition. All trash, debris, construction scraps and broken/deteriorated machinery shall be removed from the site by the end of each week. If off loaded construction materials are not used within 2 weeks, they shall be screened from public view. All sidewalks, driveways and public/private roadways fronting the subject site shall be broom cleaned at the end of each business day.
- 10. A pre-construction meeting is required with city staff for projects that:
 - a) Require a City encroachment permit, a Caltrans encroachment permit, or a City grading permit; or
 - b) Have 5 dwelling units or more; or
 - c) Have a total of 5,000 square feet of building or more; or
 - d) Have a creek setback requirement; or
 - e) Are required to have a pre-construction meeting under a specific condition of approval.
- 11. All permits and/or inspection fees required shall be paid in full prior to final occupancy being granted unless otherwise stipulated by the City.
- 12. All required construction signage and any required tree-protection shall be posted and available for City inspection at the time of the Pre-construction meeting or, if no pre-construction meeting is required, prior to commencing construction. If these measures are not in place at the time of the pre-construction meeting, a re-inspection fee will be required, and issuance of building permit will be delayed.
- 13. The Planning Director shall interpret applicable requirements in the event of any redundancy or conflict in conditions of approval.

Planning Department Standard Conditions of Approval:

- 14. This approval is valid for a period of three (3) years during which time the rights granted must be exercised. However, the applicant may request one (1) one-year extension of this Use Permit from the Planning Director, pursuant to Zoning Ordinance §17.400.100.
- 15. The light source for all exterior lighting fixtures shall be shielded from adjacent properties. Cut sheets for all exterior lighting shall be submitted as part of the Design Review or other planning application.
- 16. For projects with new foundations or retaining walls less than 10' away from a required setback property lines shall be physically identified (string line or equal), and the applicant shall submit a letter or certificate from a licensed surveyor that confirms that the structure complies with the approved setbacks prior to placing the foundation. For any project that includes new foundations or retaining walls more than 10' away from a required setback, the applicant may apply for a waiver from this requirement from the City Engineer and Planning Department.
- 17. For any project that includes new structures within 2 feet of the allowed height limit, a letter or certificate from a surveyor confirming that the height of the roof complies with the approved plans shall be submitted to the Planning Department at the earliest point possible.

- 18. All landscape and irrigation plans must be designed in accordance with the most current City of Sebastopol landscape requirements. Prior to providing water service for new landscape areas, or improved or modified landscape areas, the Planning Department must review and approve the project's working drawings for planting and irrigation systems. Any question regarding the City of Sebastopol current water conservation and Landscape Ordinance should be directed to the Planning Department.
 - New construction and rehabilitated (renovations or changes made to sites with an existing irrigation system) landscape projects will be affected by these requirements if the altered landscape area is greater than 500 square feet.
- 19. For any new housing unit development, the developer/owner shall submit the total amount of fees and exactions associated with the project prior to issuance of certificate of occupancy or final inspection.

Engineering and Public Works Department Standard Conditions of Approval:

- 20. All projects are subject to Impact Fees as adopted by the City Council, which are due at the time of issuance of the Building Permit unless otherwise stipulated by the City.
- 21. An Encroachment Permit is required from the Public Works Department for any and all work within the public right-of-way. If the work is within a CalTrans right-of way, an Encroachment Permit from CalTrans shall also be procured by the applicant. Encroachment Permit shall not be issued until the City Engineer approves the applicant's site improvement plans.
- 22. Construction within the public right-of-way is limited to that necessary to support the lot's use. This may include but is not limited to: driveways, sidewalks and any utility connections. For all improvements within the public right of way, the applicant shall submit plans to adequately describe the work. Plans shall include but not be limited to drainage details, cross-sections, driveway/roadway grades and utility locations as necessary.
- 23. The applicant shall prepare and submit site improvement plans for the construction of all improvements including water, sanitary sewer, storm drain, water quality facilities, roadway improvements, curbs, gutters, sidewalks, elevated or structural pedestrian walkways, landscaping, landscape irrigation, signing, striping, joint trench and streetlights. All design and construction shall conform to the latest edition of the City of Sebastopol Design and Construction Standards and other applicable codes, standards, guidelines and specifications. Public improvement drawings shall be drafted in the City-approved sheet format.
- 24. Once approved by the City Engineer, the applicant shall submit PDF files of the signed improvement plans. As-Built record drawings shall also be submitted as PDF files.
- 25. Deviations from City Standards and applicable Code requirements shall be approved by the City Engineer. The applicant's engineer shall request all design exceptions in writing.
- 26. Any improvements, public or private, damaged during construction shall be replaced,

- by the applicant, in-kind or with new improvements. All cracked, broken, or uplifted sidewalk, driveway and/or curb and gutter fronting the property shall be replaced. Applicant shall coordinate with the Public Works Department prior to the first submittal of project improvement plans to identify the extents and limits of replacement.
- 27. An erosion and sediment control plan are required as part of the building permit application. The plan shall be prepared by a certified erosion control specialist and in full compliance with CASQA standards, The plan is subject to review and approval by the Engineering Department prior to the issuance of the building or grading permit. No modifications to the approved plans shall be made without approval of the City Engineer.
- 28. Mailbox plans and locations shall be approved by the Sebastopol Postmaster prior to improvement plan approval. The developer shall provide a letter and exhibit showing mailbox locations from the Sebastopol Postmaster approving mailbox locations.
- 29. City Public Water and Sewer and Drainage utility easements as required by the City Engineer utility companies shall be provided within the development. Easement locations shall be subject to review and approval by the City Engineer.

Roadway Improvements:

- 30. The improvement plans for the first phase of development shall include and provide for the construction of all offsite improvements as required to support full project build-out. Each subsequent phase of development shall construct sufficient onsite roadway and utility improvements to support the cumulative development proposed to be constructed as approved by the City Engineer.
- 31. Road closures, if permitted by the Project Approval, will only be permitted with prior authorization from the Public Works Department consistent with the City's road closure policy. Signs containing details of the proposed closure must be posted 48 hours in advance. Coordinate road closures with the Sebastopol Public Works Department. Contact the Public Works Department at 707-823-5331 to obtain a road closure permit.
- 32. An emergency vehicle access, meeting the requirements of the Sebastopol Fire Department shall be constructed.
- 33. All private driveway areas less than 24-foot wide shall require the approval of the Sebastopol Fire Department.
- 34. Sidewalk warps shall be provided to allow a clear five-foot walkway at all locations, including areas where mailboxes, street furniture, streetlights, street signs and fire hydrants are to be installed, or as otherwise approved by the City Engineer.
- 35. The structural section of all public road improvements shall be designed using a soil investigation which provides the basement soils R-value and expansion pressure test results. A copy of Geotechnical report and structural section calculations shall be submitted with the first improvement plan check.
- 36. The structural section of the private on-site drive aisles and parking areas shall meet the requirements and recommendations of the geotechnical report for the project.
- 37. Retaining walls and retaining curbs may be required to protect damage to trees as determined by a licensed Arborist. All retaining structures shall be designed and

- constructed to minimize damage to trees.
- 38. Pedestrian curb ramps, meeting City standards and current accessibility requirements, shall be provided at all intersections and crosswalks where sidewalks are proposed.

Drainage Improvements:

- 39. All project related flooding impacts shall be mitigated by the project developer. Drainage improvements shall be designed by a Civil Engineer registered in the State of California in accordance with the Sonoma County Water Agency's Flood Management Design Manual (FMDM). Public and private drainage improvements shall be shown on the improvement plans and the City Engineer may require the applicant to acquire the review and recommendations by the Sonoma County Water Agency (Sonoma Water) prior to approval by the City Engineer. Private storm drain easements will be required for any portions of the private storm drain not entirely located with the lot being served or for any portion of a private utility located on an adjacent parcel.
- 40. No lot-to-lot drainage will be allowed between the project site and any adjacent parcels. No concentrated drainage may discharge across sidewalks. All site drains must be connected to the public storm drain system or discharged through the face of curb or to an established waterway.
- 41. Plans and certifications shall demonstrate compliance of all improvements, including building finished floor elevations, with the City's Flood Ordinance, to the satisfaction of the Building Official and City Engineer. Building finished floor elevations shall be constructed at a minimum of 2 foot above the 100-year storm event water surface elevation as determined by the City and certified by the project engineer. The Engineer of Record shall provide a signed and stamped letter indicating the project meets the requirements of the Ordinance before plan approval.

Stormwater Quality:

- 42. Projects that create or replace 10,000 square feet or more of impervious surface area are subject to design and construction requirements of the most recent edition of City of Sebastopol Low Impact Development (LID) Technical Design Manual. Improvement plans with required LID design features shall be approved by the City Engineer.
- 43. Projects that will disturb 1.0 acre or more of developed or undeveloped land shall provide evidence that a Notice of Intent (NOI) has been submitted by the applicant and received by the State Water Resources Control Board for a General Construction Activity Storm Water Permit. Two copies of the project Storm Water Pollution Protection Plan (SWPPP) shall be provided to the City prior to issuing a grading permit, encroachment permit, or building permit.
- 44. For required LID features constructed on private property or on street frontage, the owner shall provide a Declaration Letter to the City Manager regarding the owner's commitment to ongoing maintenance of said LID features (LID Declaration) prior to occupancy.

Grading:

- 45. The improvement plans shall include a site-grading plan prepared by a Civil Engineer registered in the State of California as part of the required improvement drawings. Lots shall be generally designed to drain to public and private streets or parking areas, unless otherwise approved in the interest of tree preservation or other unusual circumstances.
- 46. The City of Sebastopol shall require a grading permit for projects that meet these requirements.
 - a) Cut or fill exceeding 50 cubic yards
 - b) Cut or fill greater than 3 feet in depth
 - c) Cut creating a cut slope greater than 5 feet in height and steeper than 2 units horizontal to 1 unit vertical
 - d) Fill intended to support a structure or surcharge greater than 1 foot in depth or placed on terrain with a natural slope steeper than 15 percent
- 47. When required by the Building Official the applicant shall submit to the City for review and approval, a detailed Geotechnical Report prepared by a Geotechnical Engineer registered in the State of California. The grading plan shall incorporate the recommendations of the approved Geotechnical Report.
- 48. Where soil or geologic conditions encountered during grading operations are different from those anticipated in the Geotechnical Report, or where such conditions warrant changes to the recommendations contained in the original soil investigation, a revised soil or geologic report shall be submitted for approval by the City Engineer. It shall be accompanied by an engineering and geological opinion as to the safety of the site from hazards of land slippage, erosion, settlement, and seismic activity.
- 49. Existing wells, septic tanks and/or underground fuel storage tanks that are defective or will no longer be in use shall be permanently destroyed or removed under permit and inspection by the Sonoma County Permit and Resource Management Department, Well and Septic Division and/or Sonoma County Environmental Health or other designated agency. Underground fuel storage tanks are subject to UST regulations of the State Water Resources Control Board.
- 50. The grading plan shall clearly show all existing survey monuments and property corners and shall state that they shall be protected and preserved. Should monuments be damaged or destroyed during construction, they shall be replaced by the developer.
- 51. Improvements plans shall include an erosion control (winterization) plan. The plan shall include an order of work and staging/scheduling component indicating when facilities must be installed and when they may be removed.
- 52. Sewer services and laterals shall be CCTV inspected to determine if the service needs to be removed and replaced. A copy of the CCTV report shall be provided to the City Engineer. A waiver for CCTV inspection may be waived by the City Engineer, if the sewer lateral has been replaced within ten years of the submittal of the improvement plans. A copy of the documentation evidencing such replacement shall be included in the submittal package.
- 53. If the proposed project is located in or adjacent to a waterway, within an area

designated as habitat for threatened or endangered species, or other special status area, it possibly falls under the jurisdiction of another agency such as the United States Army Corps of Engineers, the California Regional Water Quality Control, or the California Department of Fish & Wildlife, U. S. Fish & Wildlife Service, etc. These agencies shall be contacted to determine if the project lies within their respective jurisdictions. All necessary permits and/or approvals shall be obtained prior to the City issuing any permits. If permits are not required, a letter stating so shall be submitted to the City as part of the record.

54. Trees and vegetation shall be trimmed according to Section 8.12 of the Sebastopol Municipal Code. Trees and shrubs shall be kept trimmed so that the lowest branches projecting over public properties provide a clearance of not less than eight (8) feet over sidewalks and not less than twelve (12) feet over streets.

Fire Department. Standard Conditions of Approval:

- 55. The address shall be posted in accordance with requirements of the California Building Code and California Fire Code. The Fire Chief shall review and approve all requests for new addresses. Inspection and signoff of address posting shall be coordinated through Building Department.
- 56. Smoke and CO detectors shall be installed in accordance with the California Building Code. Final inspection and signoff of smoke detectors shall be coordinated through Building Department.
- 57. Noncombustible roofing shall be provided for:
 - a. All new roofs shall be non-combustible.
 - b. Roof Repairs or replacement:
 - i. Less than 25% no requirement
 - ii. 25Hr to 50% Class C minimum
 - iii. 50% or more Non-Combustible
 - c. In no case shall the roofing material used to be less fire resistive than the existing roof.

NOTE: A "noncombustible" roof is a Class A roof (for other than Group R Occupancies, a Class A or Class A assembly) as defined in the California Building Code and approved by the Building Department.

58. Prior to occupancy, a spark arrester shall be installed on the chimney(s) 3/8" mesh minimum.

Building Department Standard Conditions of Approval:

- 59. All construction shall comply with all applicable Title 24 Codes in effect at the time of building permit submittal. It is the responsibility of the designer(s) to ensure that all applicable Title 24 codes, as well as any applicable Sebastopol Municipal Codes are incorporated into the design.
- 60. The project shall comply with the Green Building regulations contained in the Sebastopol Municipal Code that are in effect at the time of building permit submittal.

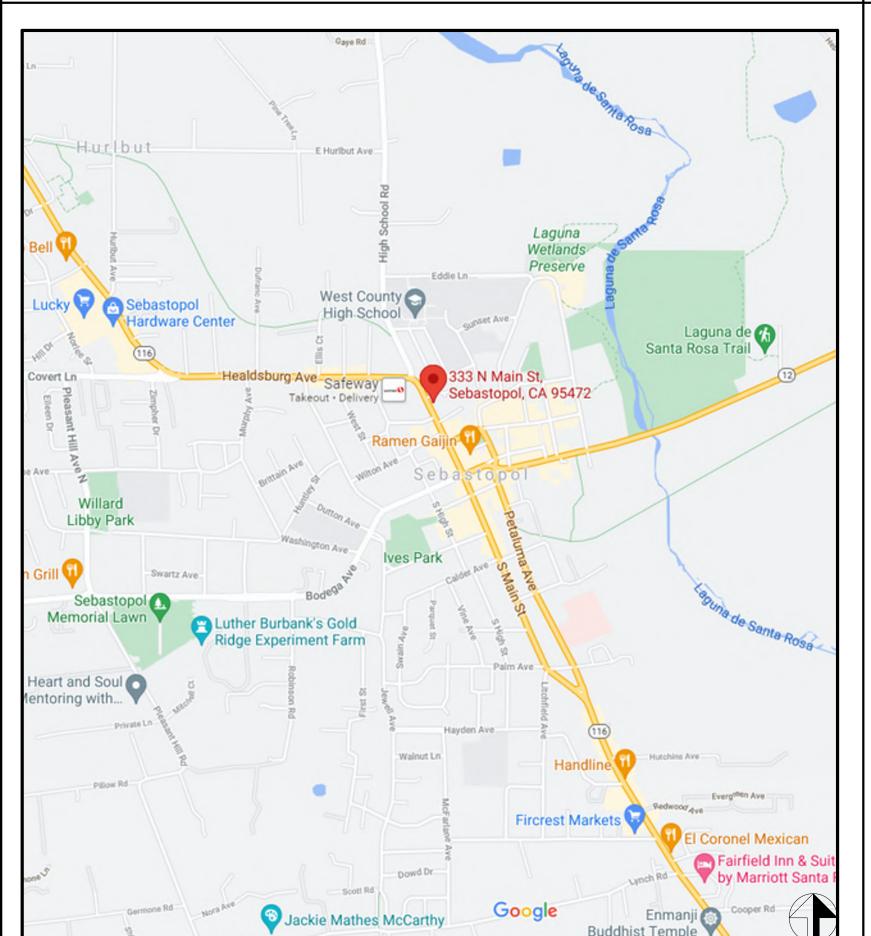
END OF STANDARD CONDITIONS OF APPROVAL

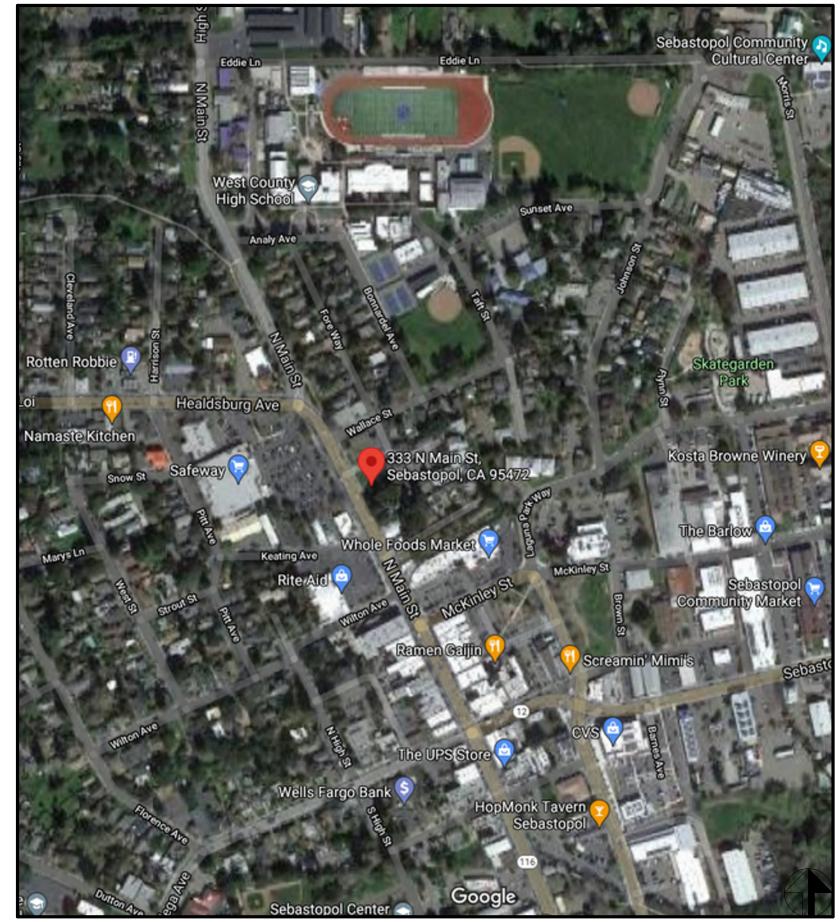
SONOMA COUNTY HABITAT FOR HUMANITY SEBASTOPOL TOWNHOUSES

333 NORTH MAIN STREET, SEBASTOPOL, CA 95472



LOCATION MAP VICINITY MAP





004-670-022000 ASSESSOR'S PARCEL NO. HABITAT FOR HUMANITY OF SONOMA COUNTY OWNER: 1201 PINER ROAD, SUITE 500 SANTA ROSA, CA 95402 CITY OF SEBASTOPOL PLANNING DEPARTMENT GOVERNING AGENCY 7120 BODEGA AVENUE SEBASTOPOL, CA 95472 CITY OF SEBASTOPOL ZONING ORDINANCE **GOVERNING CODES:** 2019 CALIFORNIA BUILDING CODE THE PROJECT AT 333 NORTH MAIN STREET CONSISTS OF **SCOPE OF WORK:** OWNHOUSE. THE GARAGES WILL BE ACCESSED FROM A DRIVEWAY THAT IS EXISTING AT THE NORTH EDGE OF THE PROPERTY. THE SITE IMPROVEMENTS WILL INCLUDE A RETAINING WALL, GRADING, LANDSCAPING, PATIOS, WALKWAYS AND UTILITIES. THE TOWNHOUSES WILL BE PRIVATELY OWNED SINGLE FAMILY RESIDENTIAL, R-3 PER CRC <u>GROUP:</u> **CONSTRUCTION TYPE: ALLOWABLE BLDG AREA:** RESIDENTIAL, R-3 PER CRC UNLIMITED FIRST FLOOR 3,924 S.F. **ACTUAL BLDG AREA:** SECOND FLOOR TOTAL BUILDING AREA FLOOR AREA RATIO: FLOOR AREA RATIO WITH EASEMENT AREAS DEDUCTED: **ZONING:** 7,286 S.F. **SITE AREA:** 5,994 S.F. SITE AREA WITH EASEMENT AREAS DEDUCTED: LOT COVERAGE: **NUMBER OF STORIES:** 40 FT MAX BUILDING HEIGHT ALLOWED: <u>ACTUAL BUILDING HEIGHT:</u>

PROJECT DATA

333 NORTH MAIN STREET

SEBASTOPOL, CA 95472

PROJECT ADDRESS:

PARKING REQUIRED:

PARKING PROVIDED:

REQUIRED SETBACKS (PRIMARY BUILDING):

REQUIRED SETBACKS (ACCESSORY BUILDING

PROPOSED SETBACKS (PRIMARY BUILDING):

PROPOSED SETBACKS (ACCESSORY BUILDING)

NOT FOR CONSTRUCTION



PROJECT:

SONOMA COUNTY HABITAT FOR HUMANITY SEBASTOPOL TOWNHOUSES

333 NORTH MAIN STREET SEBASTOPOL, CA 95472



SHEET INDEX

PROJECT TEAM

LEGAL DESCRIPTION

PARCEL: 004-670-022000

ARCHITECTURE

200 E STREET

8 SPACES

4 SPACES

FRONT - 0 FT

SIDE - 0 FT REAR - 5 FT FRONT - 0 FT

SIDE - 0 FT REAR - 3 FT

FRONT - 5 FT

SIDE - 1.5 FT REAR - 9 FT

SIDE - 5 FT REAR - 16.5 FT FRONT - 5 FT JEFF KATZ ARCHITECTURE

SANTA ROSA, CA 95404

Contact: Jeff Katz, AIA jeff@jeffkatzarchitecture.com

(707) 544-3920 / (707) 544-2514 (FAX)

Description T-1 TITLE SHEET C1.00 SITE PLAN C1.0 PROJECT INFO OVERALL SITE PLAN PRELIMINARY GRADING, DRAINAGE, & UTILITY PLAN SITE SECTIONS C3.0 DETAILS PRELIMINARY LANDSCAPE PLAN A1.1 SITE PLAN A1.2 EXISTING SITE PHOTOGRAPHS FIRST AND SECOND FLOOR PLANS ENLARGED PLANS A2.3 ROOF PLAN EXTERIOR ELEVATIONS SCHEMATIC RENDERINGS **BUILDING SECTIONS**

PLANNING REVIEW DESIGN REVIEW 10/15/2

Description:

CONCEPTUAL

DESIGN REVIEW 01/10/22 RESUBMITTAL

NOT FOR CONSTRUCTION

Project Number: 210401

Approved By: JK

Checked By: JB

Drawn By: SC

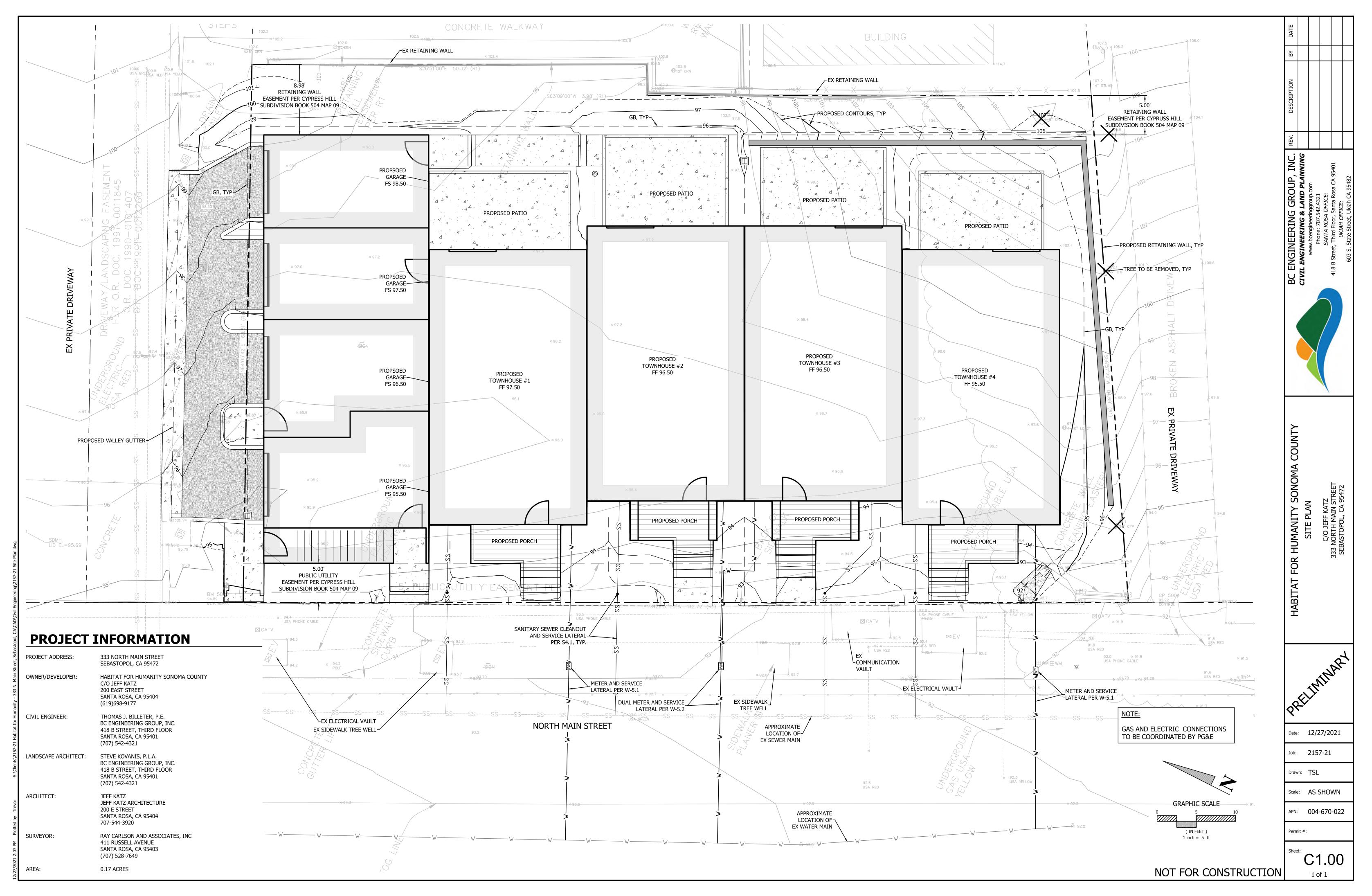
Sheet Title:

TITLE SHEET

SHEET NUMBER:

T-1

age 18 of 33



PROJECT INFORMATION

PROJECT ADDRESS: 333 NORTH MAIN STREET SEBASTOPOL, CA 95472

OWNER/DEVELOPER: HABITAT FOR HUMANITY SONOMA COUNTY

C/O JEFF KATZ 200 EAST STREET SANTA ROSA, CA 95404 (619)698-9177

CIVIL ENGINEER: THOMAS J. BILLETER, P.E.
BC ENGINEERING GROUP, INC
418 B STREET, THIRD FLOOR

SANTA ROSA, CA 95401 (707) 542-4321

LANDSCAPE ARCHITECT: STEVE KOVANIS, P.L.A.
BC ENGINEERING GROUP, INC
418 B STREET, THIRD FLOOR
SANTA ROSA, CA 95401

(707) 542-4321

JEFF KATZ
JEFF KATZ ARCHITECTURE

SANTA ROSA, CA 95404

200 E STREET

707-544-3920

SURVEYOR:

RAY CARLSON AND ASSOCIATES, INC
411 RUSSELL AVENUE
SANTA ROSA, CA 95403
(707) 528-7649

AREA: 0.17 ACRES

PRELIMINARY EARTHWORK SUMMARY

CUT = 560 CY FILL = 20 CY NET = 540 CY (CUT/FILL)

ARCHITECT

DISTURBED AREA = 0.19 ACRES WDID # NA

EXACT SHRINKAGE, CONSOLIDATION AND SUBSIDENCE FACTORS AND LOSSES DUE TO CLEARING OPERATIONS ARE NOT INCLUDED. ESTIMATED EARTHWORK QUANTITIES AREA BASED ON THE DIFFERENCE BETWEEN EXISTING GROUND AND PROPOSED FINISH GROUND AND COULD VARY ACCORDING TO THESE FACTORS. CONTRACTOR SHALL CONFIRM EXISTING TOPOGRAPHY, SHALL REVIEW THE SITE AND THE GEOTECHNICAL REPORT(S), AND SHALL PERFORM AN INDEPENDENT QUANTITY TAKEOFF AND BID ACCORDINGLY.

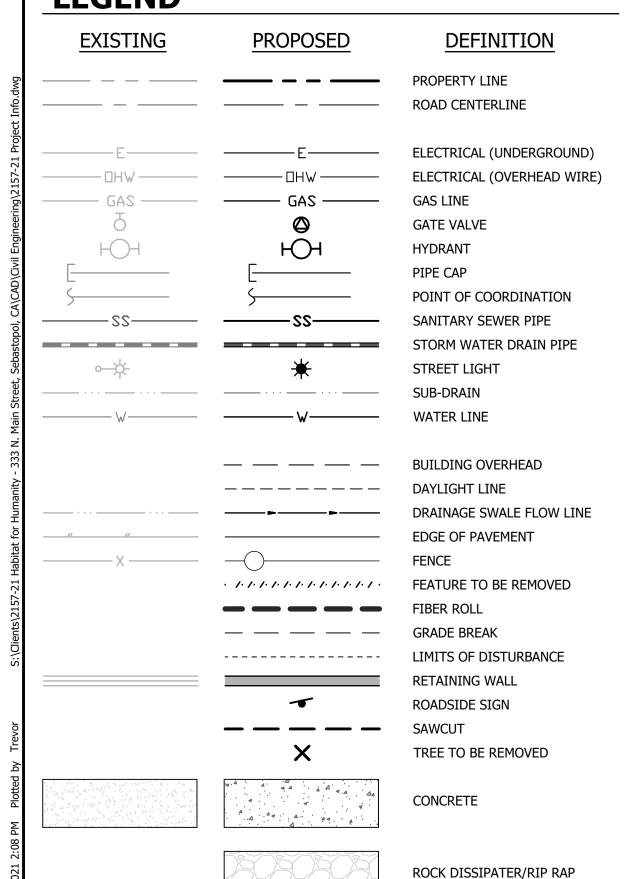
PURPOSE STATEMENT

THE PURPOSE OF THIS PROJECT IS TO PROVIDE PRELIMINARY GRADING AND DRAINAGE IMPROVEMENTS FOR NEW RESIDENTIAL UNITS AND ASSOCIATED GARAGES TO SUPPORT DESIGN REVIEW SUBMITTAL.

SURVEY NOTE

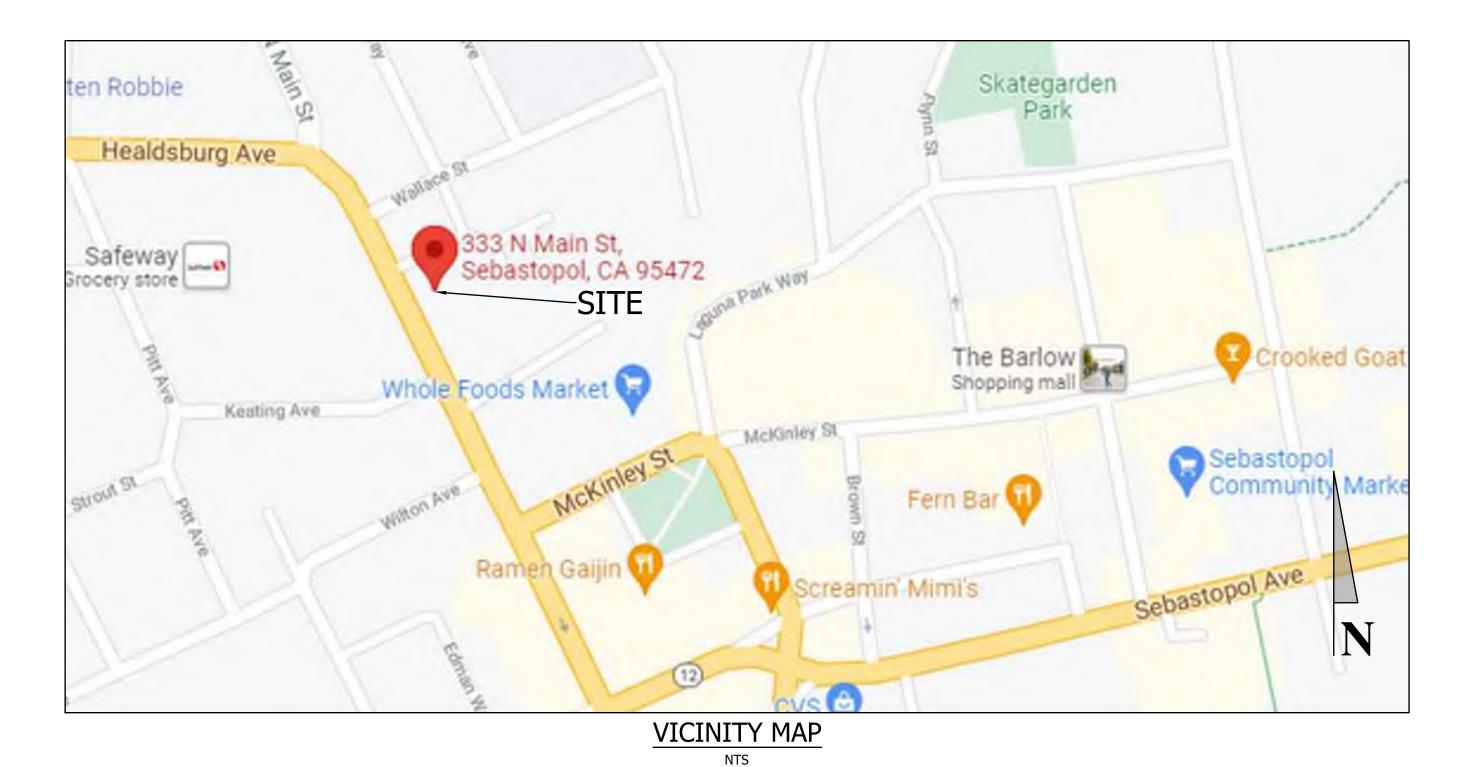
BENCHMARK NOTE: DESCRIPTION OF BENCHMARK:#3 RABAR AND RED CAP - POINT 5000 ASSUMED ELEVATION: 94.89 FEET CONTOUR INTERVAL = 1 FOOT

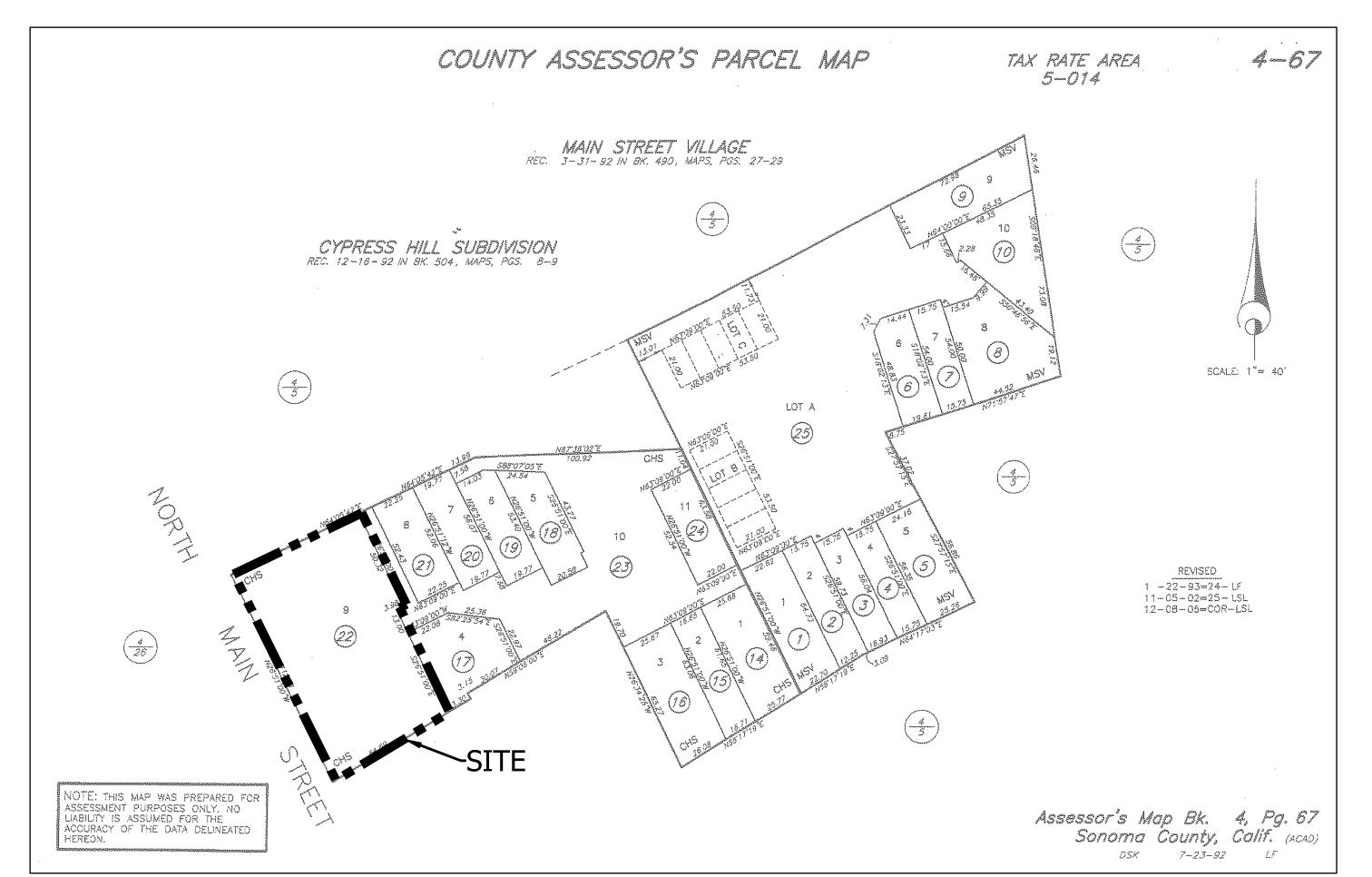
LEGEND



PRELIMINARY GRADING AND DRAINAGE DRAWINGS FOR HABITAT FOR HUMANITY SONOMA COUNTY

333 NORTH MAIN STREET SEBASTOPOL, CA 95472 APN: 004-670-022





ASSESSORS PARCEL MAP

NTS

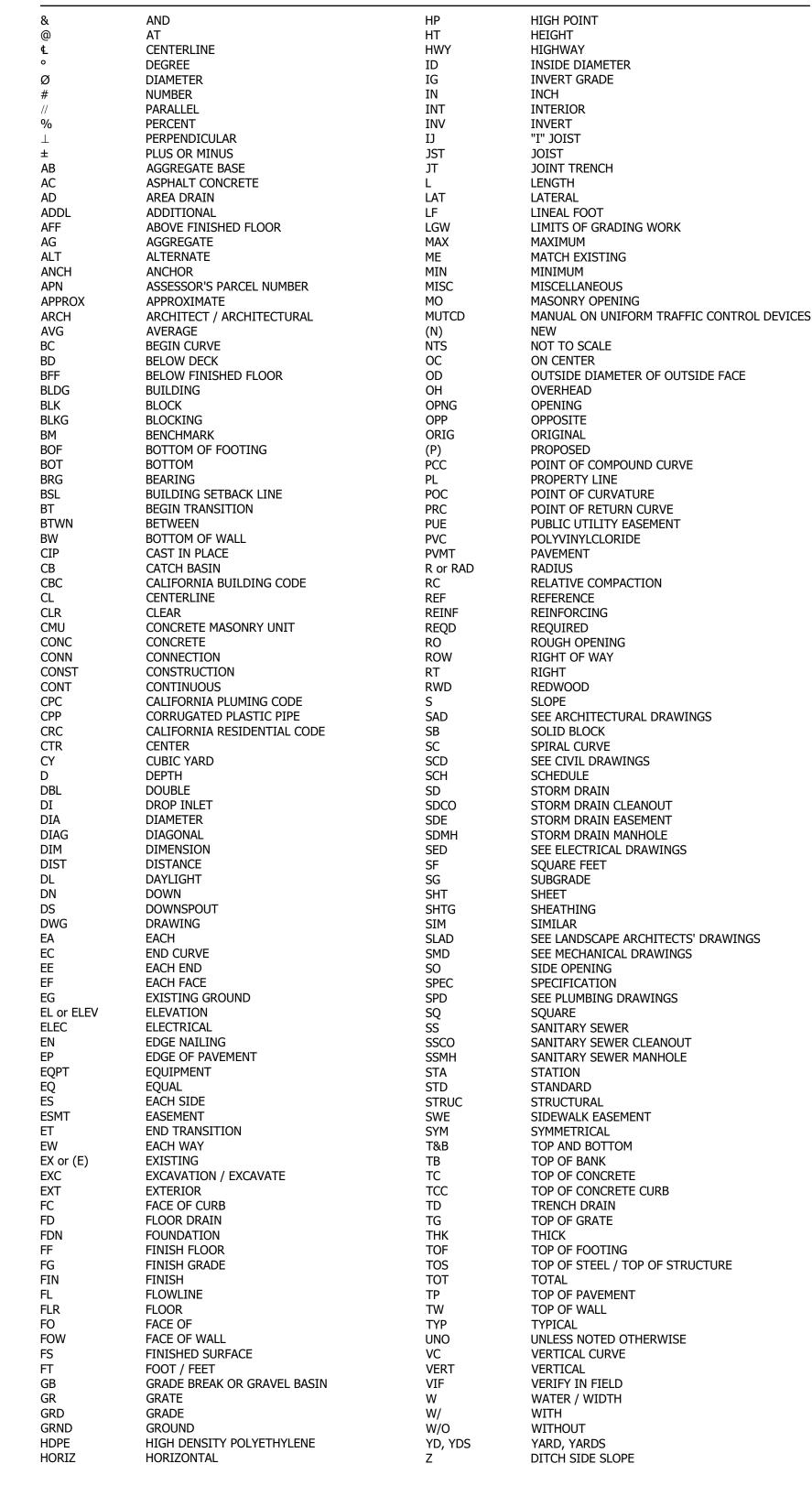
SHEET INDEX

C1.0 PROJECT INFO
C1.2 OVERALL SITE PLAN

C2.0 PRELIMINARY GRADING, DRAINAGE, & UTILITY PLAN

C2.1 SITE SECTIONS
C3.0 DETAILS

ABBREVIATIONS



NOT FOR CONSTRUCTION

Date: 12/27/2021

Drawn: TSL / EK / JAB

Scale: AS SHOWN

APN: 004-670-022

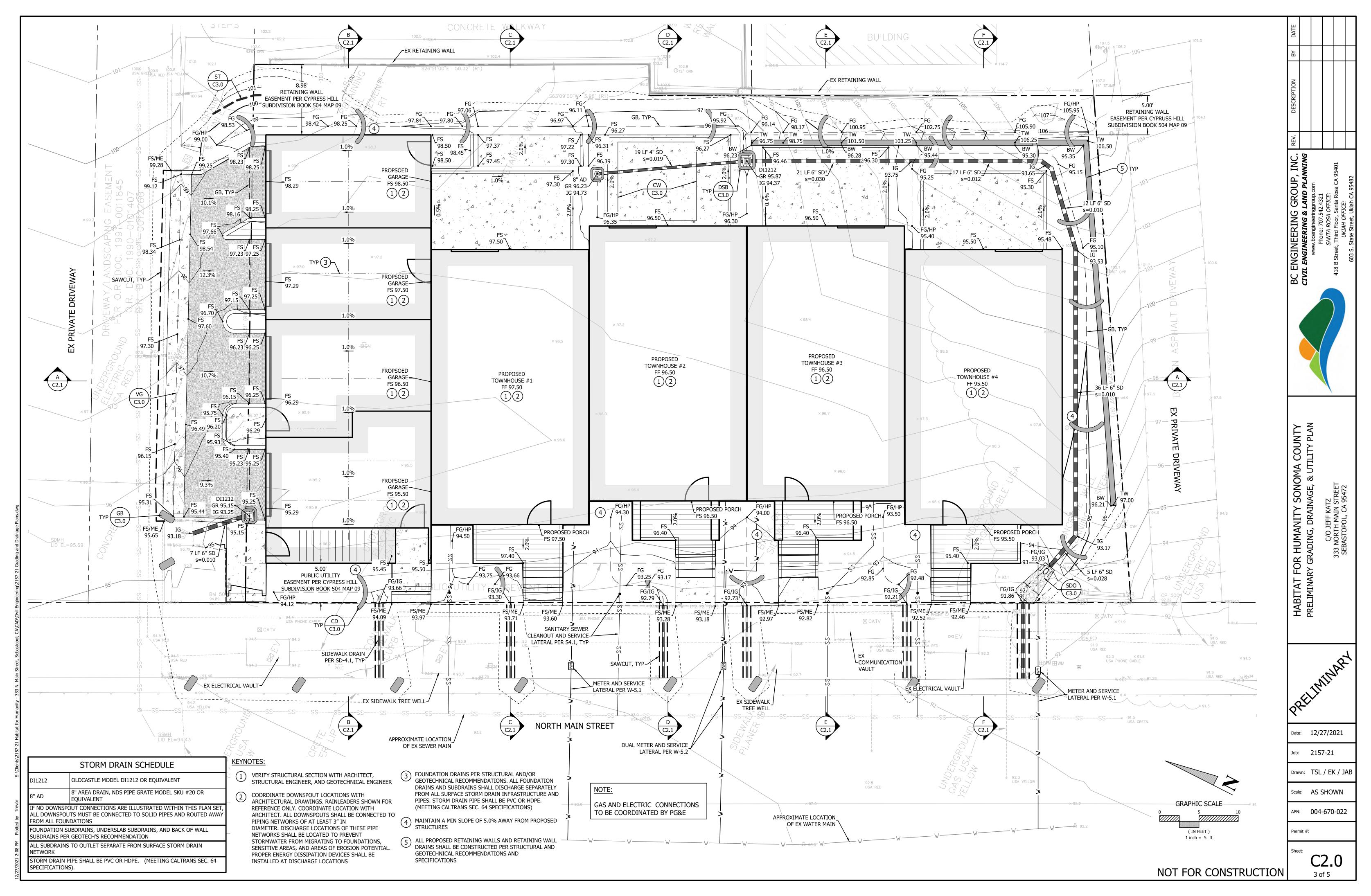
Permit #:

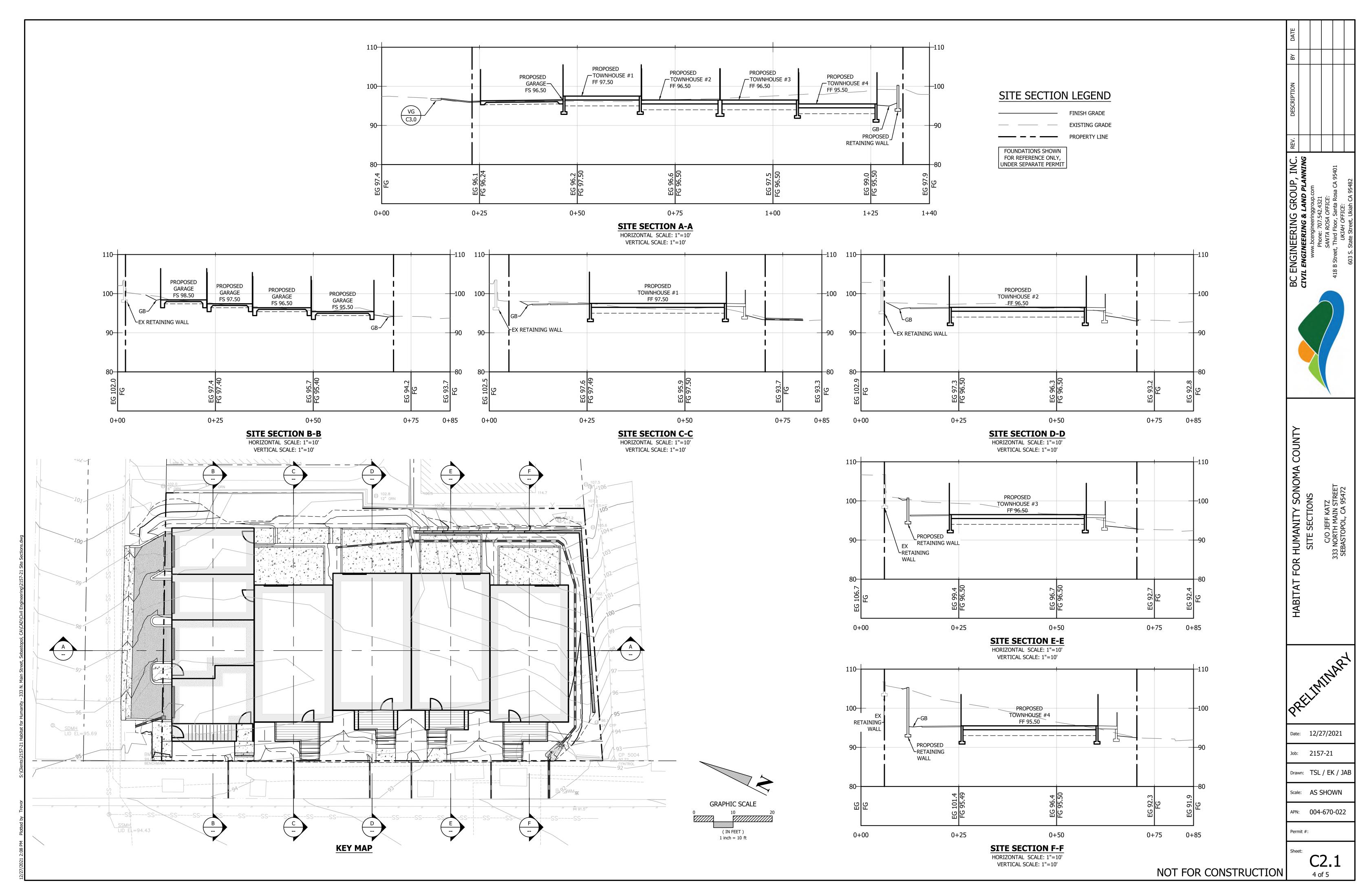
Job: 2157-21

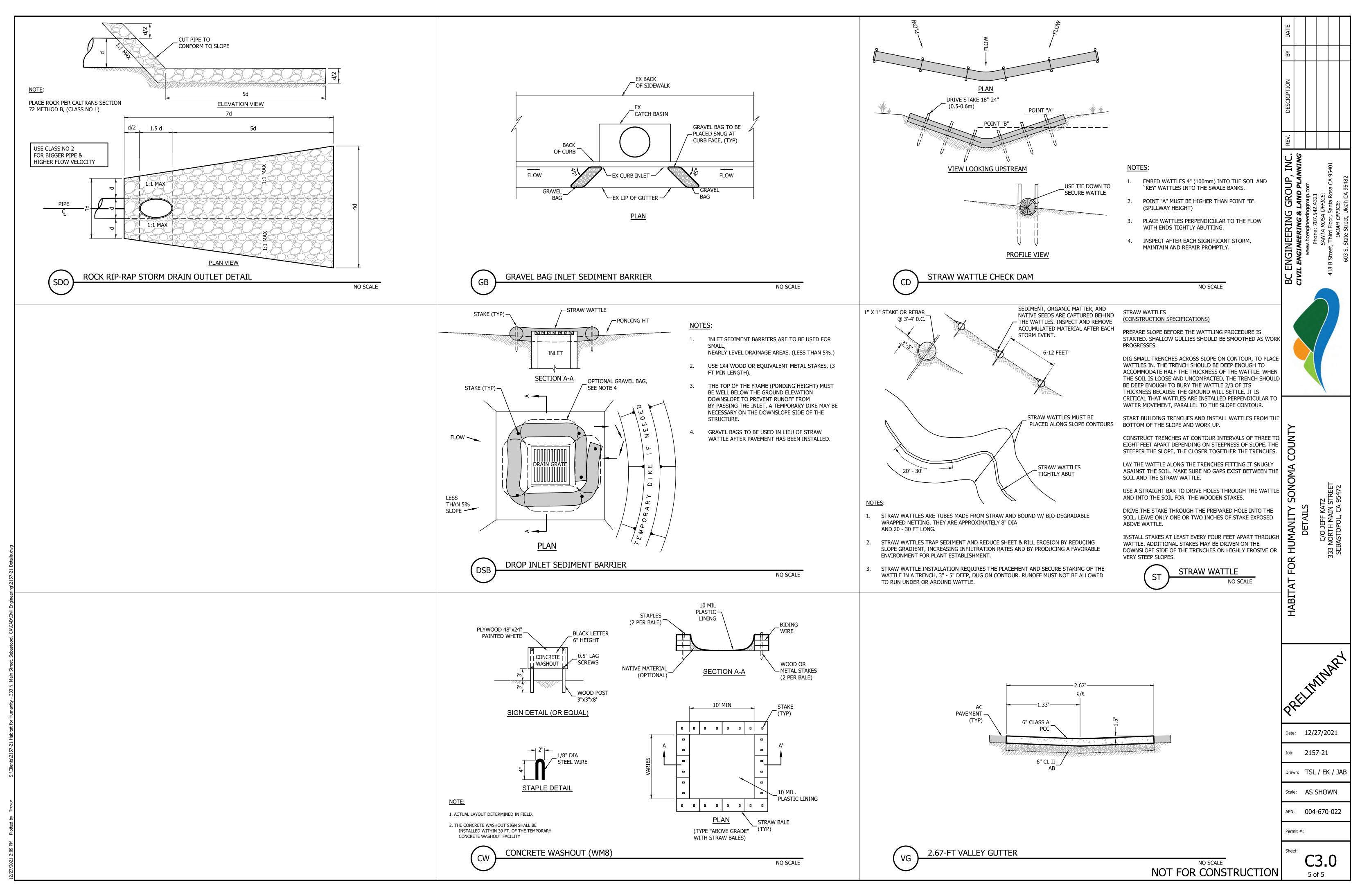
HUMANITY SONOMA PROJECT INFO

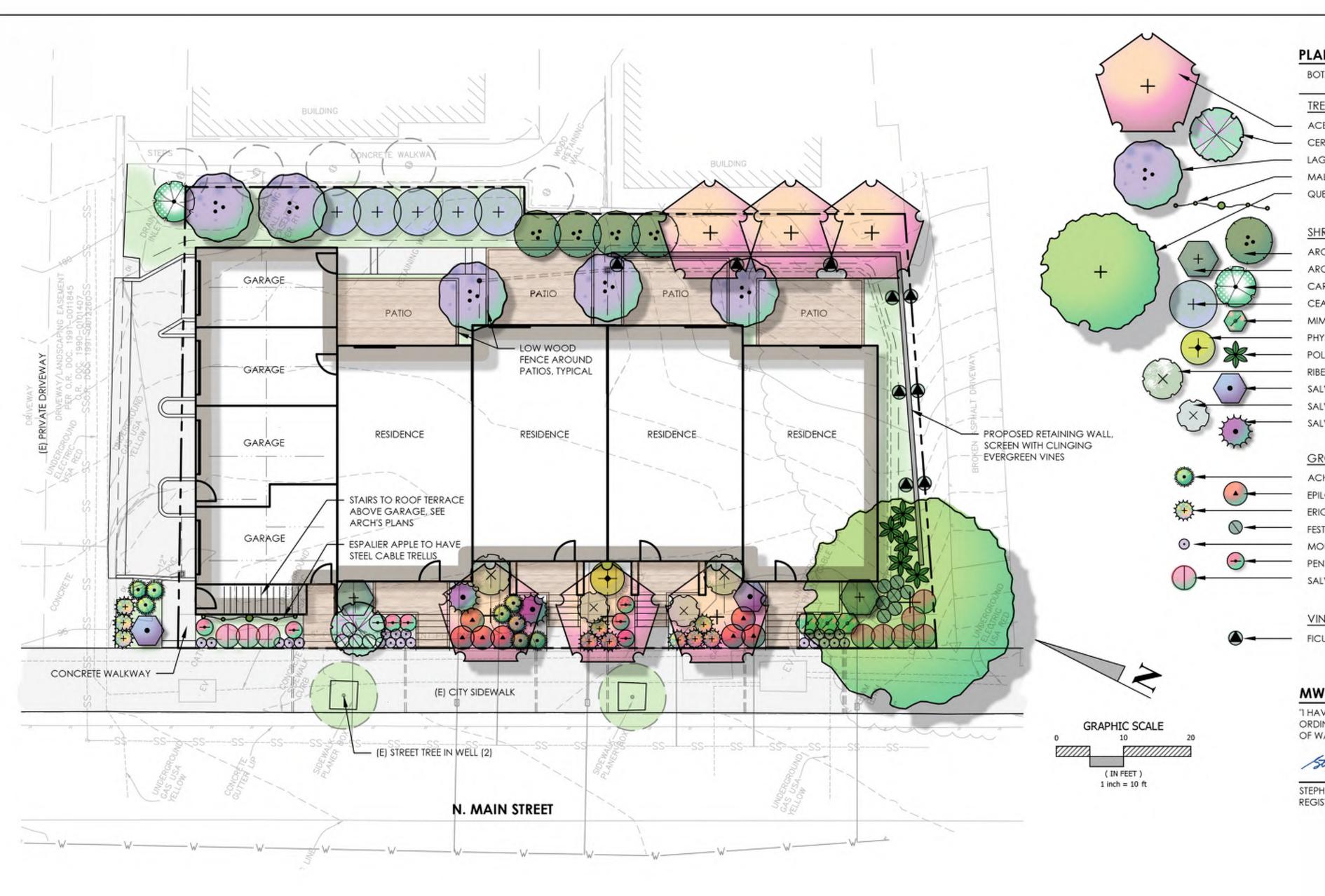
FOR











PLANTING LEGEND

BOTANICAL NAME / COMMON NAME

		SIZE	RATE	(HxW)	(HXW)	-7-3-0	1.000.000.0000.0000.0000.0000.0000.0000.0000
TREES							
ACER R. "ARMSTRONG" / "ARMSTRONG" RED MAPLE	М	24" BOX	FAST	24'x 8'	60'x15	6	STANDARD TREE FORM
CERCIS OCCIDENTALIS / WESTERN REDBUD	VL	15 GAL	MODERATE		12'x12"	1	MULTI-TRUNK FORM
LAGERSTROEMIA "CATAWBA" / "CATAWBA" CRAPE MYRTLE	L	24" BOX	MODERATE	10'x8'	15'x10'	5	STANDARD TREE FORM
MALUS 'GRAVENSTEIN' / GRAVENSTEIN APPLE	М	BARE ROOT	MODERATE	6'x10'	6'x10'	1	ESPALIER ON WALL
QUERCUS KELLOGGII / BLACK OAK	L	24" BOX	MODERATE	18'x10'	60'x40'	1	STANDARD TREE FORM
SHRUBS							
ARCTOSTAPHYLOS 'AUSTIN GRIFFITHS' / MANZANITA	L	15 GAL	FAST	4'x8'	6'x12'	4	6' O.C. SPACING
ARCTOSTAPHYLOS 'HOWARD MCMINN' / MANZANITA	L	5 GAL	FAST	4'x4'	6'x6'	2	6' O.C. SPACING
CARPINTERIA CALIFORNICA / BUSH ANEMONE	М	5 GAL	MODERATE	4'x3'	7'x5'	1	5' O.C. SPACING
CEANOTHUS 'CONCHA' / 'CONCHA' CA LILAC	L	5 GAL	FAST	6'x6'	8'x10'	5	6' O.C. SPACING
MIMULUS AURANTIACUS / STICKY MONKEYFLOWER	L	5 GAL	FAST	3'x3'	3'x3'	3	3' O.C. SPACING
PHYSOCARPUS ' DART'S GOLD' / NINEBARK	L	5 GAL	MODERATE	5'x5'	5'x5'	1	5' O.C. SPACING
POLYSTICHUM MUNITUM / WESTERN SWORD FERN	м	5 GAL	MODERATE	3'x3'	4'x6"	5	4" O.C. SPACING
RIBES "WHITE ICICLE" / "WHITE ICICLE" FLOWERING CURRANT	L	5 GAL	MODERATE	4'x3'	8'x6'	2	6' O.C. SPACING
SALVIA 'ALLEN CHICKERING' / 'ALLEN CHICKERING' SAGE	L	5 GAL	FAST	4'x4'	5'x5"	2	6' O.C. SPACING
SALVIA APIANA / WHITE SAGE	L	5 GAL	FAST	4'x4'	4'x5'	2	5' O.C. SPACING
SALVIA L. 'MIDNIGHT' / MEXICAN SAGE	L	5 GAL	FAST	3'X4'	4'X6'	2	5' O.C. SPACING
GROUNDCOVERS & PERENNIALS							
ACHILLEA 'MOONSHINE' / 'MOONSHINE' YARROW	L	1 GAL	FAST	18"x3"	18'x3'	8	3' O.C. SPACING
EPILOBIUM 'EVERETTE'S CHOICE' / CA FUCHSIA	L	1 GAL	FAST	1'x4'	1'x4'	7	3' O.C. SPACING
ERIGERON G. 'WAYNE RODERICK' / 'WAYNE RODERICK' DAISY	L	1 GAL	FAST	1'x3'	1'x3'	10	3' O.C. SPACING
FESTUCA CALIFORNICA / CA FESCUE	L	1 GAL	FAST	2'x2'	2'x2'	11	2" O.C. SPACING
MONARDELLA 'RUSSIAN RIVER' / COYOTE MINT	L	1 GAL	FAST	18"x18"	18"x18"	21	1.5' O.C. SPACING
PENSTEMON 'FIREBIRD' / 'FIREBIRD' BEARDTONGUE	М	1 GAL	FAST	2'x3'	2'x3"	8	2.5' O.C. SPACING
SALVIA SPATHACEA/ HUMMINGBIRD SAGE	L	1 GAL	FAST	1'X3'	1'X5'	9	3' O.C. SPACING
VINES							
FICUS PUMILA / CREEPING FIG	м	5 GAL	FAST	6"X12"	6"X12'	9	3' O.C. SPACING

WUCOLS CONTAINER GROWTH

MWELO STATEMENT

"I HAVE COMPLIED WITH THE CRITERIA OF THE ORDINANCE AND APPLIED THEM FOR THE EFFICIENT USE OF WATER IN THE LANDSCAPE PLAN"

Stystem A. Hovamis

12/27/2021

STEPHEN A. KOVANIS D.
REGISTERED LANDSCAPE ARCHITECT #6197

LANDSCAPE AND IRRIGATION CONCEPT STATEMENT

THE PLANT MATERIALS HAVE BEEN CHOSEN TO PROVIDE YEAR-ROUND INTEREST THROUGH COLOR, TEXTURE AND SCENT AND HAVE BEEN PLACED TO ACCENTUATE THE ARCHITECTURE, SITE FEATURES, AND ADJACENT PROPERTIES. THE MAJORITY OF PLANTS ARE CALIFORNIA NATIVES AND WELL ACCLIMATED TO SEBASTOPOL'S SOIL TYPE AND CLIMATE CONDITIONS. THE DIVERSE PLANT PALETTE WILL INCREASE RESILIENCE AND PROVIDE AN ABUNDANCE OF VISUAL INTEREST FOR RESIDENTS AND PASSERS-BY ALIKE. THE FRONT YARDS OF THE INDIVIDUAL RESIDENTIAL UNITS HAVE BEEN DESIGNED COLLECTIVELY TO MAXIMIZE THE OVERALL VISUAL IMPACT ON NORTH MAIN STREET.

SIZE IN 3-5 YRS MATURE SIZE QTY. COMMENTS

A NEW IRRIGATION SYSTEM SHALL BE DESIGNED AND INSTALLED FOR THE PROPOSED LANDSCAPING AND SHALL UTILIZE THE LATEST PRODUCTS AND TECHNOLOGY FOR WATER USE EFFICIENCY. TREES SHALL BE IRRIGATED SEPARATELY FROM THE REST OF THE LANDSCAPING. IRRIGATION SYSTEM COMPONENTS SHALL INCLUDE: LOW VOLUME DRIP IRRIGATION; AN AUTOMATIC WEATHER BASED CONTROLLER WITH WEATHER SENSOR FOR WEATHER-BASED PROGRAM ADJUSTMENTS; A SUBMETER; BACKFLOW PREVENTION DEVICE; AND SHUT OFF VALVES.

PRELIMINARY WATER BUDGET CALCULATIONS

WATER EFFICIENT LANDSCAPE WORKSHEET This worksheet is filled out by the project applicant and it is a required element of the Landscape Documentation Package.

Reference Evapotranspiration (ETo) 42.0

Hydrozone # /Planting Description ^a	Plant Factor (PF)	Irrigation Method ^b	Irrigation Efficiency (IE) ⁶	(PF/IE)	Area (sq. ft.)	ETAF x Area	Estimated Tota Water Use (ETWU) ^e
Regular Landscap	e Areas						
Low H2o	0.2	drip	0.81	0.25	1,240	310	8,073
Moderate H2o	0.4	drip	0.81	0.49	350	172	4,479
					1,590	482	
				Totals	(A)	(B)	
Special Landscap	e Areas						
				1			
				1			
				1	0	0	
				Totals	(C)	(D)	
						ETWU Total	12,552
			Max	imum Allowe	d Water Allowa	nce (MAWA)	22,773

*Hydrozone #Planting Description *Irrigation Method *Irrigation *Irrigation Method *Irrigation *I

^cIrrigation Efficiency 0.75 for spray head 0.81 for drip

Eto x 0.62 x ETAF x Area
where 0.62 is a conversion
factor that converts acreinches per acre per year to
gallons per square foot per

*MAWA (Annual Gallons Allowed) = (Eto) (0.62) ((ETAF x LA) + ((1-ETAF) x SLA)) where 0.62 is a conversion factor that converts acreinches per acre per year to gallons per square foot per year, LA is the total landscape area in square feet, SLA is the total special landscape area in square feet, and ETAF is .55 for residential areas and 0.45 for non-

Low = 42.0 (0.62) [0.55 * 1240]) = 17,760 gal Moderate = 42.0 (0.62) [0.55 * 350]) = 5,013 gal MAWA = 22,773 gal

ETAF Calculations

residential areas.

verage ETA		B+A	= 0.30
otal Area	1590	(A)	1
otal ETAF x /	Area 482	(B)	

Average ETAF for Regular Landscape Areas must be 0.55 or below for residential areas, and 0.45 or below for non-residential areas.

All Landscape Areas

Total ETAF x Area	(B+D)	= 482+0
Total Area	(A+C)	= 1590+0
Sitewide ETAF	(B+D) + (A+C)	= 0.30

NOT FOR CONSTRUCTION

Stephen A. Kovanis
PLA 6197 Exp. 6/30/23

Date: 12/27/2021

PRELIMINARY LANDSCAPE

Job: 2157-21

Drawn: SK

Scale: AS SHOWN

APN: 004-670-022

Permit #:

L1.0

NOT FOR CONSTRUCTION

NOTES:

ALL POSTS

 STAIN & SEAL FENCE WITH OLYMPIC WATERGUARD TRANSPARENT STAIN, MAPLE BROWN COLOR, OR

ACCEPTANCE BY OWNER PRIOR TO STAINING FENCE

2. PROVIDE 1-1/2" GAPS BETWEEN TRELLIS BOARDS, 1/4"

4. INSTALL SIMPSON STRONG TIE POST BASE #PBS44A FOR

APPROVED EQUAL. PROVIDE SAMPLE FOR

3. ALL FASTENERS TO BE CORROSION RESISTANT

5. REDWOOD TO BE CONSTRUCTION HEART

GAPS BETWEEN FENCE BOARDS

KEY:

1 2x6 REDWOOD CAP

6 FINISH GRADE

2 1x2 REDWOOD TRELLIS

4) 1x6 REDWOOD FENCE BOARD

8 4" CRUSHED DRAIN ROCK

5 4x4 PTDF POSTS, BROWN COLOR @ 6' O.C.

7) 12" Ø x 2' CONCRETE FOOTING, SEE NOTE #4

3 1x6 REDWOOD FENCE BOARD INSTALLED OVER POSTS



PROJECT:

SONOMA COUNTY
HABITAT FOR HUMANITY
SEBASTOPOL
TOWNHOUSES

333 north main street sebastopol, ca 95472



Description: Date:

CONCEPTUAL 07/16/21 PLANNING

REVIEW

DESIGN REVIEW 10/15/21

DESIGN REVIEW 01/10/22 RESUBMITTAL

> NOT FOR CONSTRUCTION

Project Number: 210401
Approved By: JK

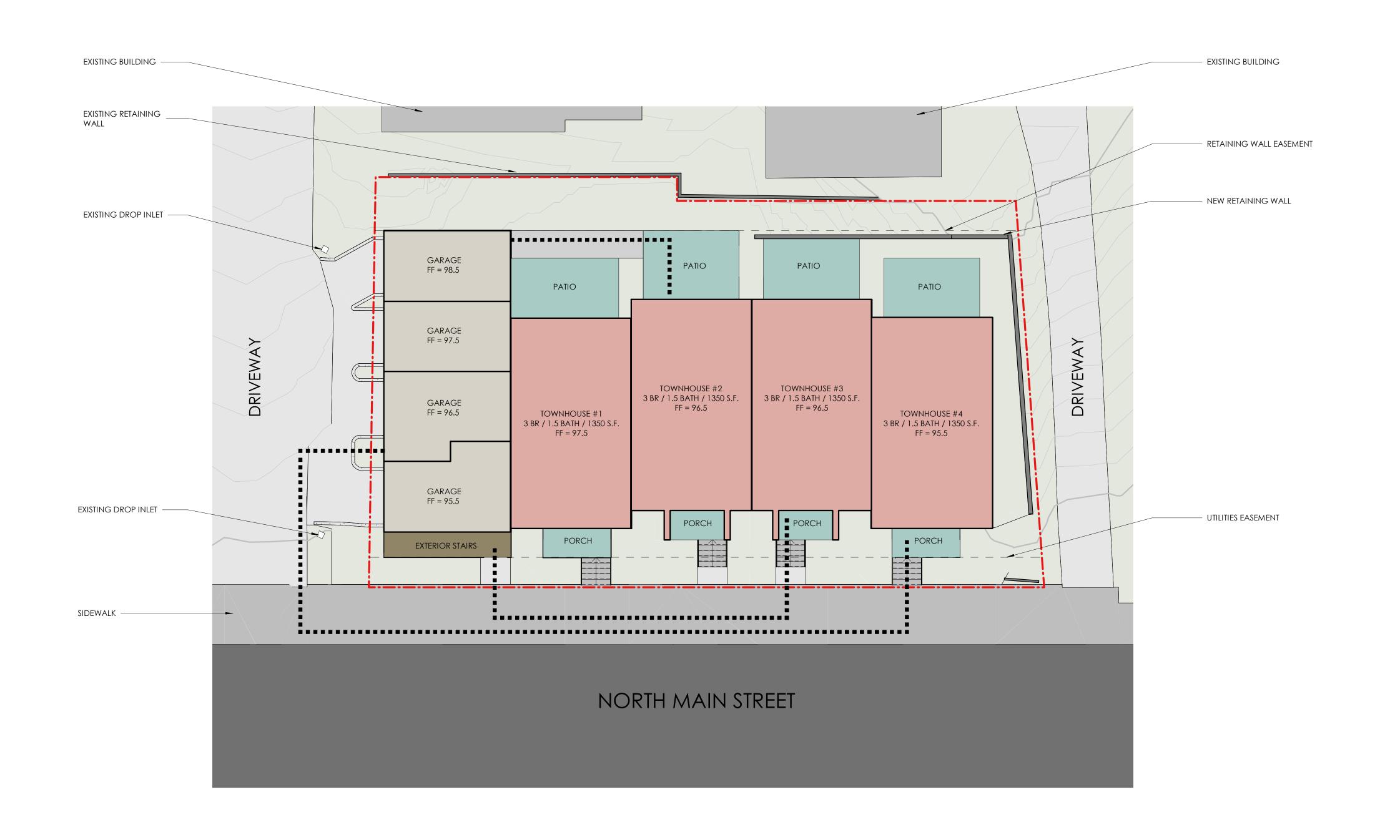
Checked By:
Drawn By:


Sheet Title:

SITE PLAN

SHEET NUMBER:

A1.









PHOTOGRAPH DESCRIPTIONS

- 1. VIEW FROM NORTHWEST CORNER OF SITE LOOKING SOUTHEAST.
- 2. VIEW FROM NORTHWEST SIDE OF SITE LOOKING EAST.
- 3. VIEW FROM VIEW FROM WEST SIDE OF SITE LOOKING EAST.
- 4. VIEW FROM NORTH SIDE OF SITE LOOKING SOUTH.
- 5. VIEW FROM NORTHEAST CORNER OF SITE LOOKING SOUTHWEST.
- 6. VIEW FROM TOP OF DRIVEWAY ON NORTH END OF SITE.
- 7. VIEW FROM SOUTH SIDE OF SITE LOOKING NORTH.
- 8. VIEW FROM SOUTHWEST SIDE OF SITE LOOKING NORTHEAST.
- 9. VIEW FROM SOUTHWEST CORNER OF SITE LOOKING NORTHEAST.





PROJECT:

SONOMA COUNTY HABITAT FOR HUMANITY SEBASTOPOL TOWNHOUSES

333 NORTH MAIN STREET SEBASTOPOL, CA 95472




Description:

CONCEPTUAL 07/16/21 PLANNING

REVIEW DESIGN REVIEW 10/15/21

DESIGN REVIEW 01/10/22 RESUBMITTAL













NOT FOR CONSTRUCTION

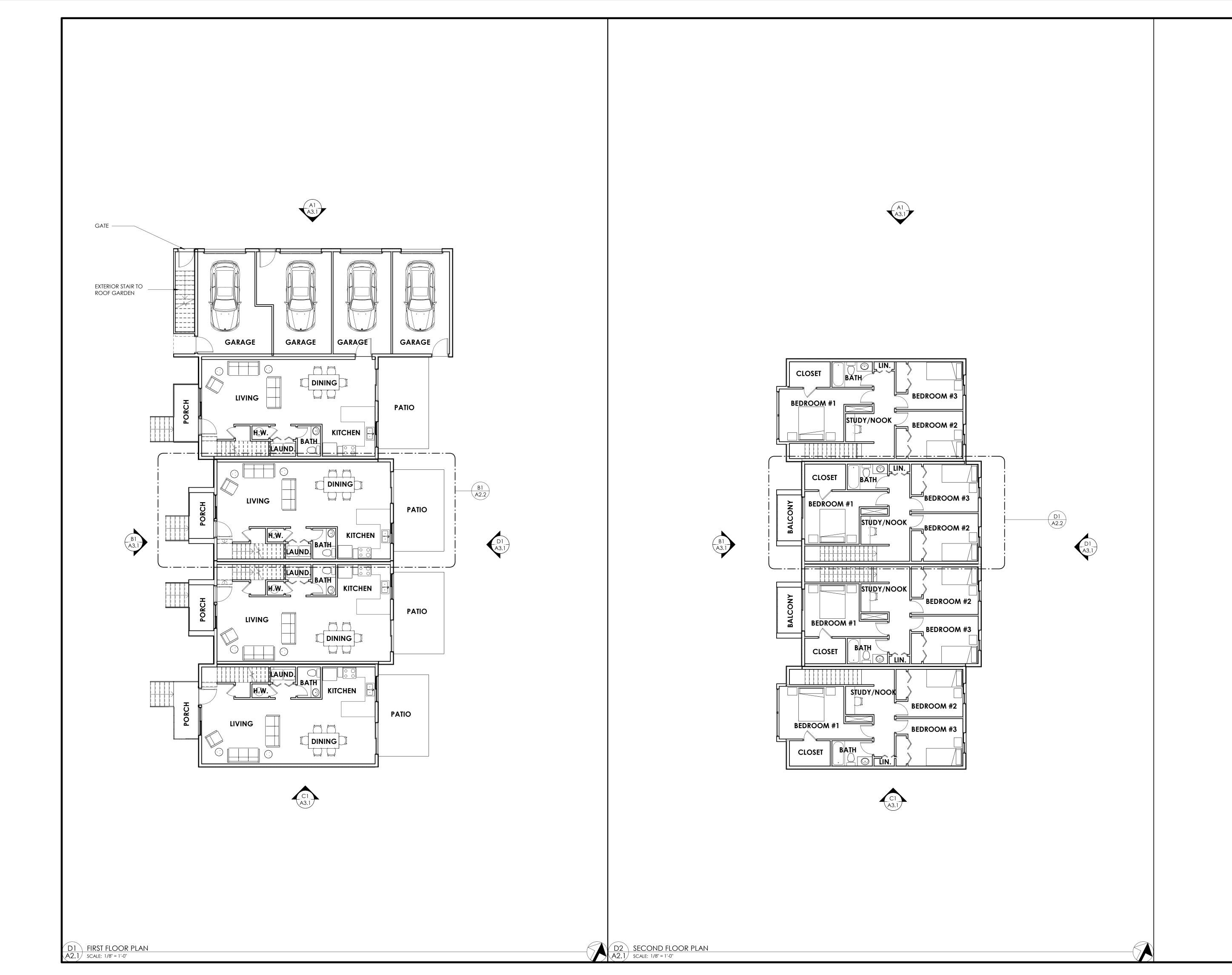
Project Number: 210401

Approved By: Checked By: Drawn By:

Sheet Title:

EXISTING SITE PHOTOGRAPHS

SHEET NUMBER:





PROJECT:

SONOMA COUNTY
HABITAT FOR HUMANITY
SEBASTOPOL
TOWNHOUSES

333 NORTH MAIN STREET SEBASTOPOL, CA 95472



Description: Date:

CONCEPTUAL 07/16/21 PLANNING REVIEW

DESIGN REVIEW 10/15/21

DESIGN REVIEW 01/10/22 RESUBMITTAL

NOT FOR CONSTRUCTION

Project Number: 210401
Approved By: JK
Checked By: JB

Sheet Title:

Drawn By:

FIRST AND SECOND FLOOR PLANS

SHEET NUMBER:

A2.1



PROJECT:

SONOMA COUNTY HABITAT FOR HUMANITY SEBASTOPOL TOWNHOUSES

333 NORTH MAIN STREET SEBASTOPOL, CA 95472



Description: Date:

CONCEPTUAL 07/16/21 PLANNING REVIEW

DESIGN REVIEW 10/15/21

DESIGN REVIEW 01/10/22 RESUBMITTAL

> NOT FOR CONSTRUCTION

Project Number: 210401
Approved By: JK

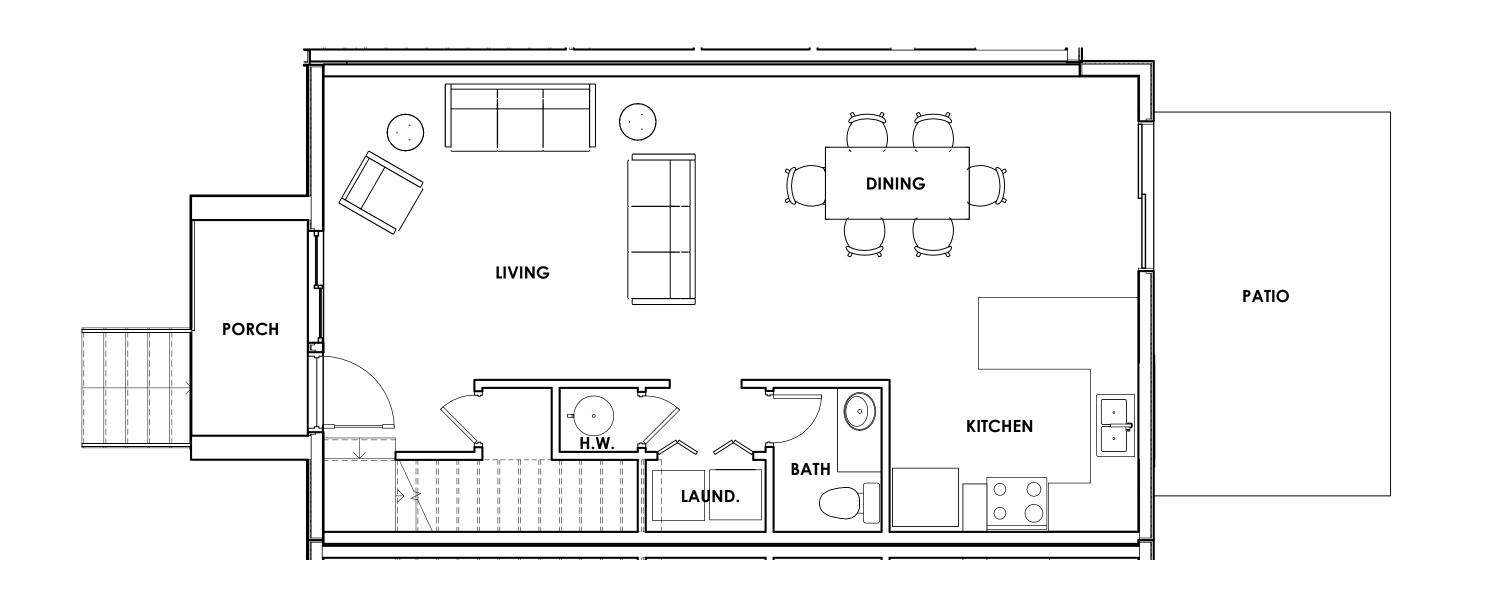
Checked By: Drawn By:

Sheet Title:

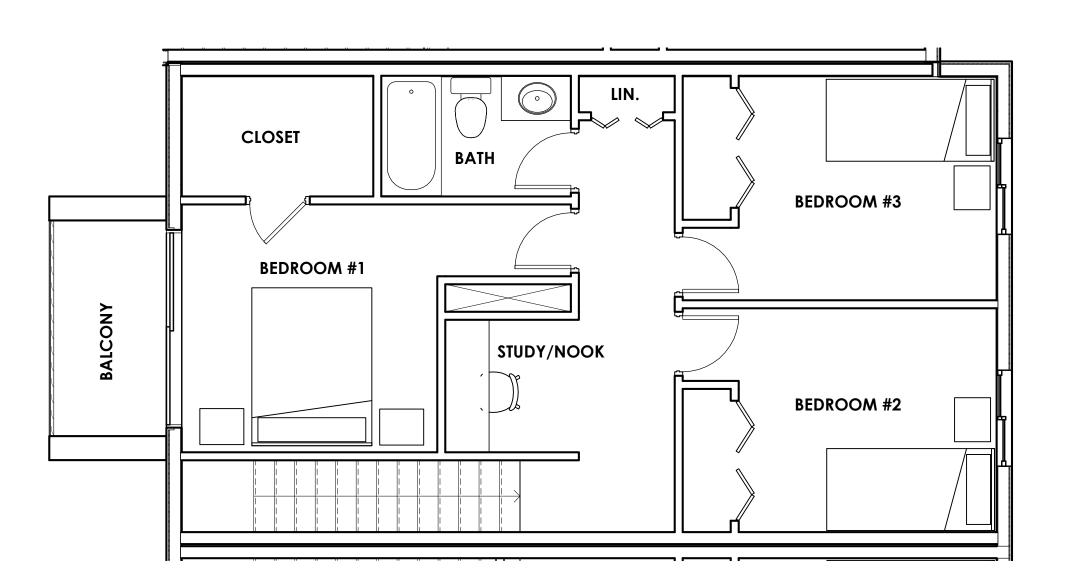
ENLARGED PLANS

Sheet number:

A2.2



B1 ENLARGED FIRST FLOOR PLAN A2.2 SCALE: 1/4" = 1'-0"





ARCHITECTURE

200 E STREET, SANTA ROSA, CA 95404
707.544.3920 | www.jeffkatzarchitecture.com

PROJECT:

SONOMA COUNTY
HABITAT FOR HUMANITY
SEBASTOPOL
TOWNHOUSES

333 NORTH MAIN STREET SEBASTOPOL, CA 95472



NOTES

1. TOP - TOP OF PARAPET

2. TOR - TOP OF ROOFING

3. ALL ELEVATIONS ARE REFERENCED TO FINISH FLOOR OF LOWER FLOOR LEVEL OF LOWEST TOWNHOUSE.

4. ROOF DRAINS TO TERMINATE AT SPLASH BLOCKS & SURFACE DRAIN TO CATCH BASINS OR SIDEWALK DRAINS AS SHOWN ON CIVIL DRAWINGS.

5. ALL ROOFING IS SINGLE PLY MEMBRANE ROOFING.

Description: Date:

CONCEPTUAL 07/16/21 PLANNING REVIEW

DESIGN REVIEW 10/15/21

DESIGN REVIEW 01/10/22 RESUBMITTAL

DESIGN REVIEW TBD RESUBMITTAL

> NOT FOR CONSTRUCTION

Project Number: 210401
Approved By: JK

Checked By:

Drawn By:

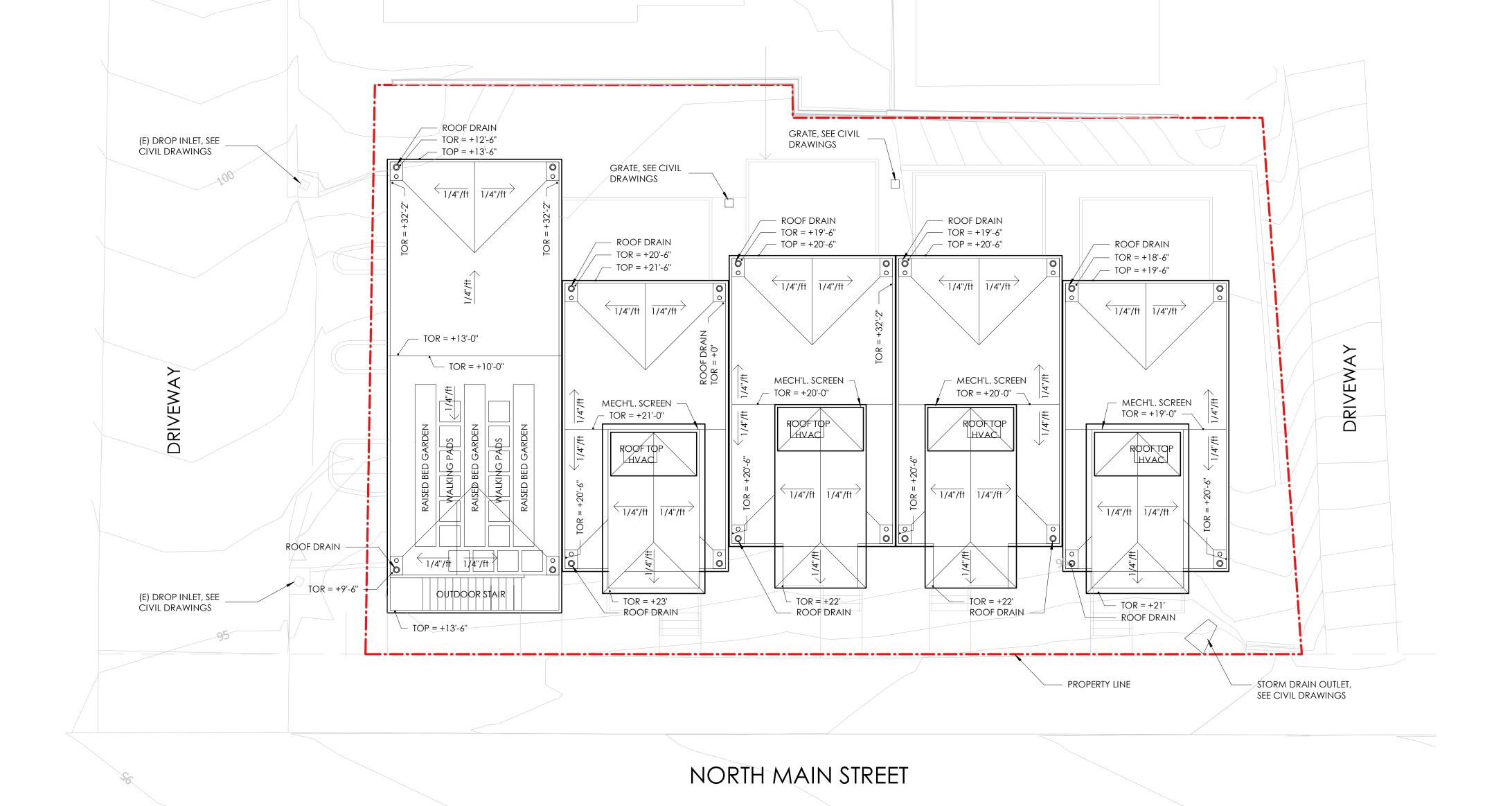
S

Sheet Title:

ROOF PLAN

SHEET NUMBER:

A2.3



EXISTING BUILDING

EXISTING BUILDING



ARCHITECTURE

200 E STREET, SANTA ROSA, CA 95404
707.544.3920 | www.jeffkatzarchitecture.com

PROJECT:

SONOMA COUNTY

HABITAT FOR HUMANITY

SEBASTOPOL

TOWNHOUSES

333 NORTH MAIN STREET SEBASTOPOL, CA 95472

Sonoma County
Habitat
for Humanity

Description: Date:

CONCEPTUAL 07/16/21 PLANNING REVIEW

DESIGN REVIEW 10/15/21

DESIGN REVIEW 01/10/22 RESUBMITTAL

NOT FOR CONSTRUCTION

Project Number: 210401
Approved By: JK
Checked By: JB
Drawn By: SC

Sheet Title:

EXTERIOR ELEVATIONS

SHEET NUMBER:

A3 1





PROJECT:

SONOMA COUNTY HABITAT FOR HUMANITY SEBASTOPOL TOWNHOUSES

333 NORTH MAIN STREET SEBASTOPOL, CA 95472



B1 VIEW FROM NORTH MAIN STREET LOOKING EAST A3.2 N.T.S.





Date: Description:

CONCEPTUAL 07/16/21 PLANNING REVIEW

DESIGN REVIEW 10/15/21

DESIGN REVIEW 01/10/22 RESUBMITTAL

NOT FOR CONSTRUCTION

Project Number: 210401 Checked By:

Sheet Title:

SCHEMATIC RENDERINGS

SHEET NUMBER:



PROJECT:

SONOMA COUNTY
HABITAT FOR HUMANITY
SEBASTOPOL
TOWNHOUSES

333 NORTH MAIN STREET SEBASTOPOL, CA 95472



Description: Date:

CONCEPTUAL 07/16/21

PLANNING REVIEW

DESIGN REVIEW 10/15/21

DESIGN REVIEW 01/10/22 RESUBMITTAL

DESIGN REVIEW TBD RESUBMITTAL

> NOT FOR CONSTRUCTION

Project Number: 210401
Approved By: JK

Checked By: Drawn By:

Sheet Title:

BUILDING SECTIONS

SHEET NUMBER:

A4.1

